#### **Parks, Recreation & Cultural Services**

PR&CS Administration, 1401 Recreation Way, Colorado Springs, CO 80905



## Agenda TOPS Working Committee

Wednesday, November 1, 2023 7:30 a.m. 1401 Recreation Way

How to call in to the meeting for citizens:

Please dial +1 (720) 617-3426 Conference ID: 494 055 957#

#### How to comment:

- For Citizen Discussion concerning items that are not on the agenda please email your comments to TOPSWorkingCommittee@coloradosprings.gov in advance of the meeting.
- For Agenda Items Before the meeting, those who wish to comment should submit their name, telephone number, and the topic or agenda item for comment to TOPSWorkingCommittee@coloradosprings.gov. If you are a participant in Microsoft TEAMs please use the chat function to indicate you would like to comment. If you have joined the meeting via conference call, please listen for your opportunity to comment. You will be called upon to comment using the last four digits of your telephone number. Please limit your comment to three minutes.

**Agenda Preview** Committee Chair **Announcements** Staff and Committee Committee **Approval of Minutes** Citizen Discussion Citizens **Action Items Presentation Items David Deitemeyer** Wayfinding Installation Update Austin Bluffs Open Space Project Update **David Deitemeyer** Fishers Canyon Master Plan Introduction **David Deitemeyer Citizen Discussion** Citizens **Adjournment** 



**TOPS Working Committee** 



## WELCOME SIGNS

Identifies the property

Consistent Welcome

Proposed at Main Entrance(s) & Trailhead

Installed at Bluestem Prairie, High Chaparral, Blodgett and Stratton Open Spaces





# KIOSK



WOW – Welcome, Orientation and Wayfinding

Single point of information

At main Trailheads and Access Points

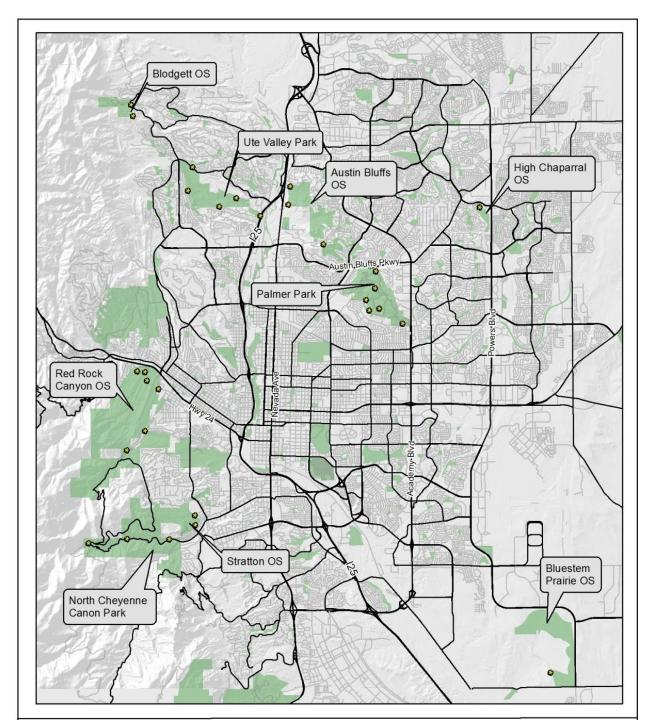
Production underway

Fabrication Art (digital files)

Construction drawings for site plans



# KIOSK







## WAYFINDING POST



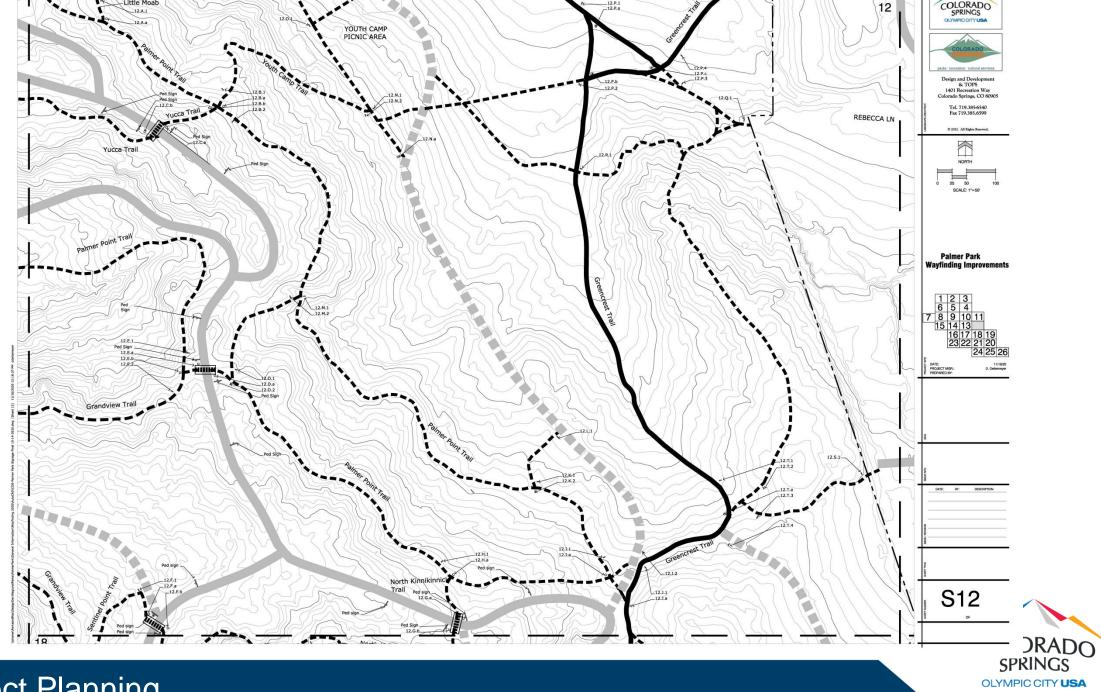
Trail-side Markers

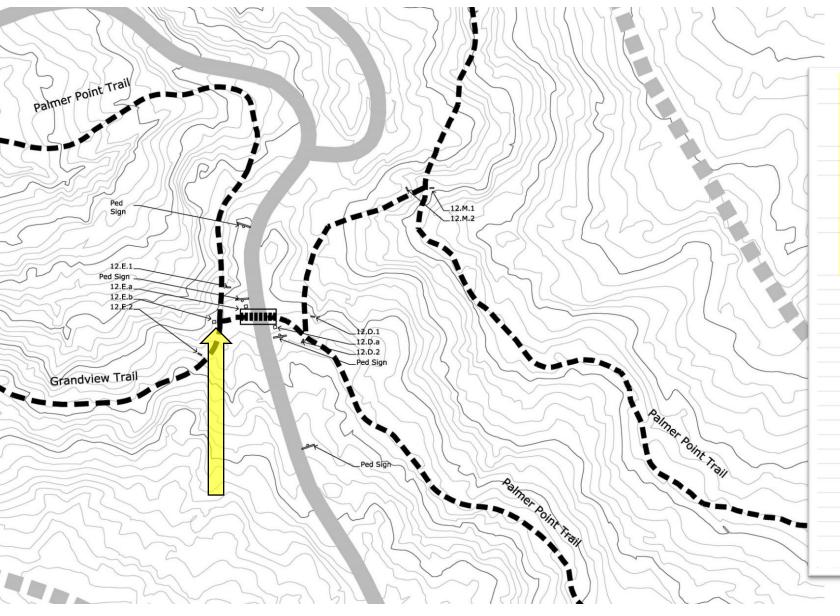
Trail name identification and route finding

Wayfinding benefits include:

- Sense of place
- Concise messaging
- Discourages social trails
- Improved navigation and user experience
- Critical for emergency and first responders
- Maintenance needs and reporting issues








12.E.b	S12	PPT left arrow
	S12L	GVT up arrow
		TO CHEYENNE TRAIL small up arrow
		TO GRANDVIEW OVERLOOK small up arrow
	L	TO NORTH KINNIKINNICK TRAIL small left arrow
	S3	PPT right arrow
	S3L	GVT left arrow
		TO NORTH CANON TRAILHEAD small right arrow
		TO CHEYENNE TRAIL small left arrow
	L	TO SOUTH CANON TRAIL small left arrow
	\$6	PPT up arrow and right arrow
		TO NORTH KINNIKINNICK TRAIL small right arrow
		TO GREENCREST TRAIL small right arrow
	S6L	TO NORTH CANON TRAILHEAD small up arrow
12.F.a	S6	SPT up arrow
	S6L	TO GRANDVIEW TRAIL up arrow
	<b>S3</b>	TRAIL CROSSING
	<b>S9</b>	TRAIL CROSSING
	S12	STOP
12.F.b	S12	SPT up arrow
	S12L	TO NORTH KINNIKINNICK TRAIL up arrow
	\$3	TRAIL CROSSING
	<b>S9</b>	TRAIL CROSSING
	<b>S6</b>	STOP
12.G.a	<b>S6</b>	NKT up arrow
	S6L	TO PALMER POINT TRAIL up arrow
	<b>S3</b>	TRAIL CROSSING
	<b>S9</b>	TRAIL CROSSING
	S12	STOP
12.G.b	<b>S6</b>	STOP
	S3	TRAIL CROSSING
	<b>S9</b>	TRAIL CROSSING
	S12	NKT up arrow
	S12L	TO NORTH KINNIKINNICK TRAIL up arrow

















## **Completed**

- Bluestem Prairie Open Space
- High Chaparral Open Space
- Rock Island Open Space
- Stratton Open Space
- Cresta Open Space
- Blodgett Open Space
- Palmer Park
- Northern Return Trail
- Chamberlain Trail (NCCP)
- Daniels Pass Trail
- Sweetwater Canyon Trail

## **In Progress**

- Ute Valley Park
- Austin Bluffs Open Space
- Red Rock Canyon Open Space
- North Cheyenne Cañon Park



## **Future Needs**

- Blodgett Open Space Master
   Plan Implementation
- Fishers Canyon Open Space –
   Master Plan Implementation
- Bear Creek Park
- Garden of the Gods Park?























## Wayfinding Costs

- Smaller /less developed OS \$3,000- \$7,000 ea
- Palmer Park \$132,000\*
- Blodgett Open Space \$19,500
- Stratton Open Space \$56,000
- Red Rock Canyon Open Space \$89,000
- Ute Valley Park \$48,000\*
- Austin Bluffs Open Space \$60,000
- North Cheyenne Cañon Park \$45,000\*

## Welcome and Kiosks costs

- Most significant project costs
- Welcome signs up to \$14,500
- Kiosks to be determined, worked to reduce

## Current balance

Through Oct 2023 – Balance \$312,943






<sup>\*</sup> Funding in addition to TOPS Open Space Sunds



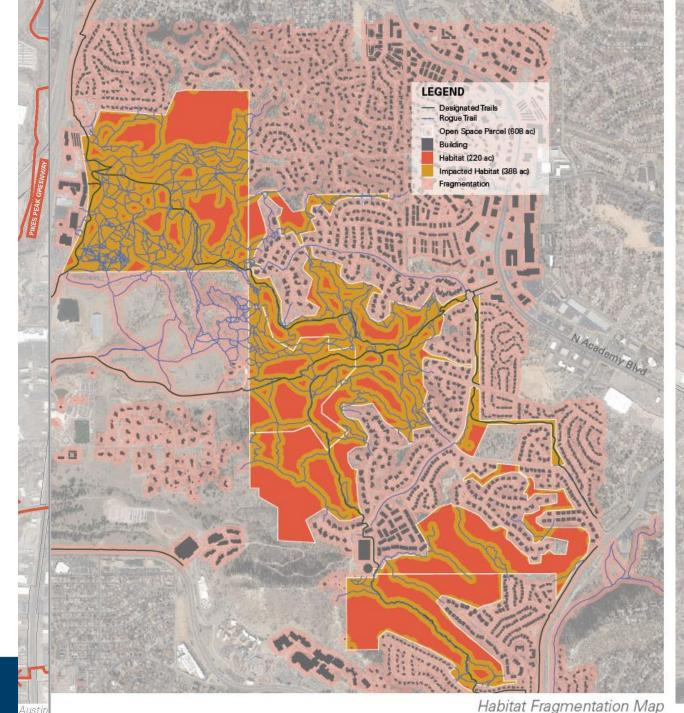
Master Plan
Implementation Update



11/01/23


David Deitemeyer – Design and Development


- 600 ac interconnected open space
- High value natural and cultural resources
- High social use on a rogue trail system
  - 33 miles trail
    - 6 miles designated and 27 miles rogue
  - 130 access points into open space
- Master plan process
  - Fall 2018 thru Spring 2020
- Approved and adopted in summer 2020



COLORADO SPRINGS OLYMPIC CITY USA

- Develop management practices that protect and preserve the natural and cultural significance of the open space
- Using sustainable design and decision making practices, develop a trail system that supports current and future recreation
- Plan for recreation users and uses that complement the natural environment
- Protect high quality habitat by providing buffers from trail uses
- Develop forest restoration and forest health strategies
- Explore partnerships and connection opportunities with University of Colorado, Colorado Springs







- Implement sustainable trail system
- Provide well-connected, designed and built trails to reduce rogue trail development
- Drainage improvements and restoration

#### **Noxious Weed Management**

- Minimize new disturbance
- Actively restore and revegetation closed trails
- Routine Monitoring

#### Wildlife Habitat Protection

- Minimize new trails in high value habitat areas
- Aggressively close and reclaim rogue trails
- Maintain and protect blocks of undistributed habitat in Natural Preservation Areas



### **Forestry Management**


- Implement forest restoration including timber stand improvement, dwarf mistletoe control and fuels mitigation
- Monitor and maintain treatment areas

### **Archeological Resource Protection**

- Avoid know archaeological sites
- Monitor condition of sites
- Provide interpretive signs are trailheads

#### **Education and Enforcement**

- Educate visitors on closures and reclamation efforts
- Convey the rich cultural history
- Develop Ranger presence and enforce violations
- Remove and eliminate encroachments on the open space





#### **Access**

Trailheads, Designated neighborhood access points, easements for critical connections

#### **Trail system**

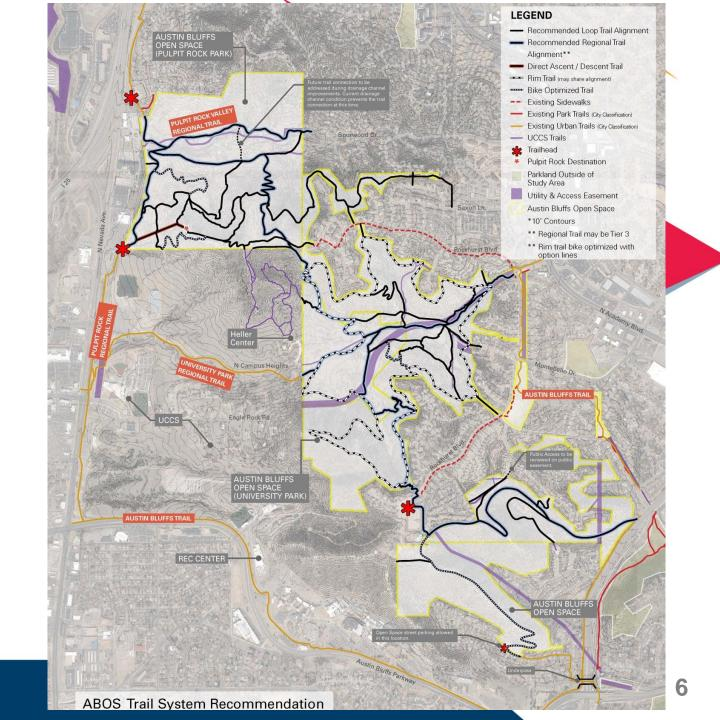
- Purposed built system
- Connections, loops and regional trails
- Bike optimized and single use

#### **Pulpit Rock area**

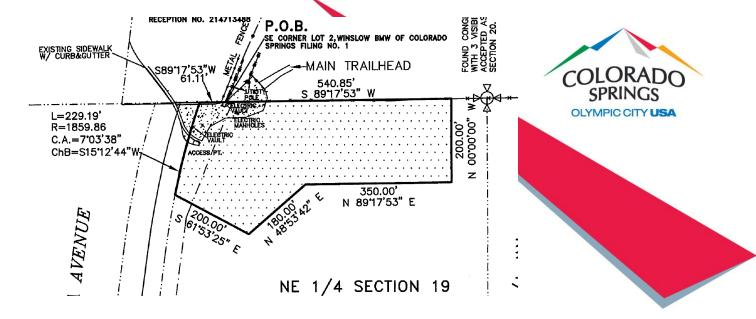
- Multi use Summit Trail
- Bike only trail
- Hiking only trail
- Open Space Restoration "Block Closures"

#### **Open Space Signage and amenities**

- Wayfinding Guidelines
- Keep natural and appropriate for the open space



- Formalize and Expand the south lot
- Reorganize and expand the north lot
- Easement Acquisition from UCCS
  - Trailhead expansion
  - Trail easement along Spine and Rim Trail
- Unsuccessful State Trails Grant pursuit in 2023






#### A Truly Collaborative Effort

- Staff lead trail building and restoration
- Trail Building Contractors
- RMFI Staff
- Volunteers for Outdoors Colorado
- Volunteer support projects
- Community Advocacy Groups
- Medicine Wheel Trail Advocates
- COSMBA









### **Trail Accomplishments Since 2020**

10.6 Miles new construction and reroute (multi-use) completed

0.5 miles of Directional Bike Only Trail

8.25 Miles of Rogue Trail Closure

#### **Current Trail System**

19.5 Miles of Designated Trails (89% completed)

13.7 miles of interconnected trails in the area (Regional Trails leading into open space)

#### **Final Trail System**

22 Miles of Designated Trail (Close to completion in 2024)

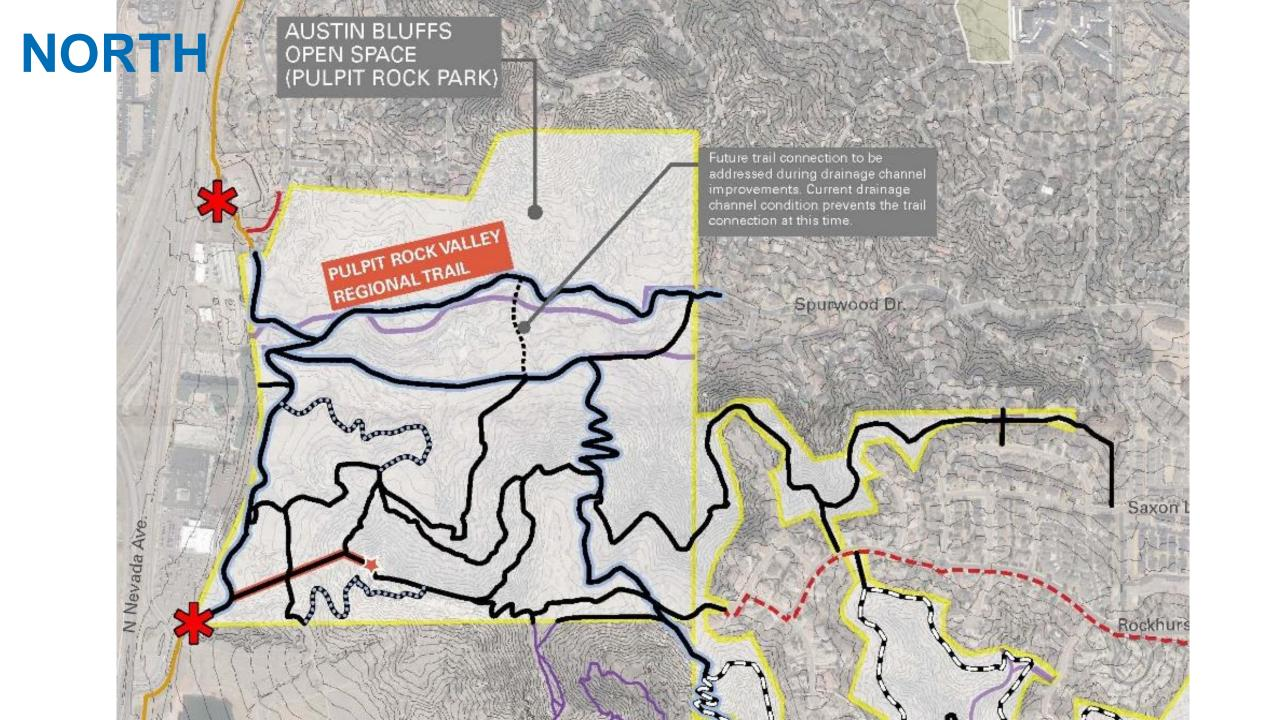


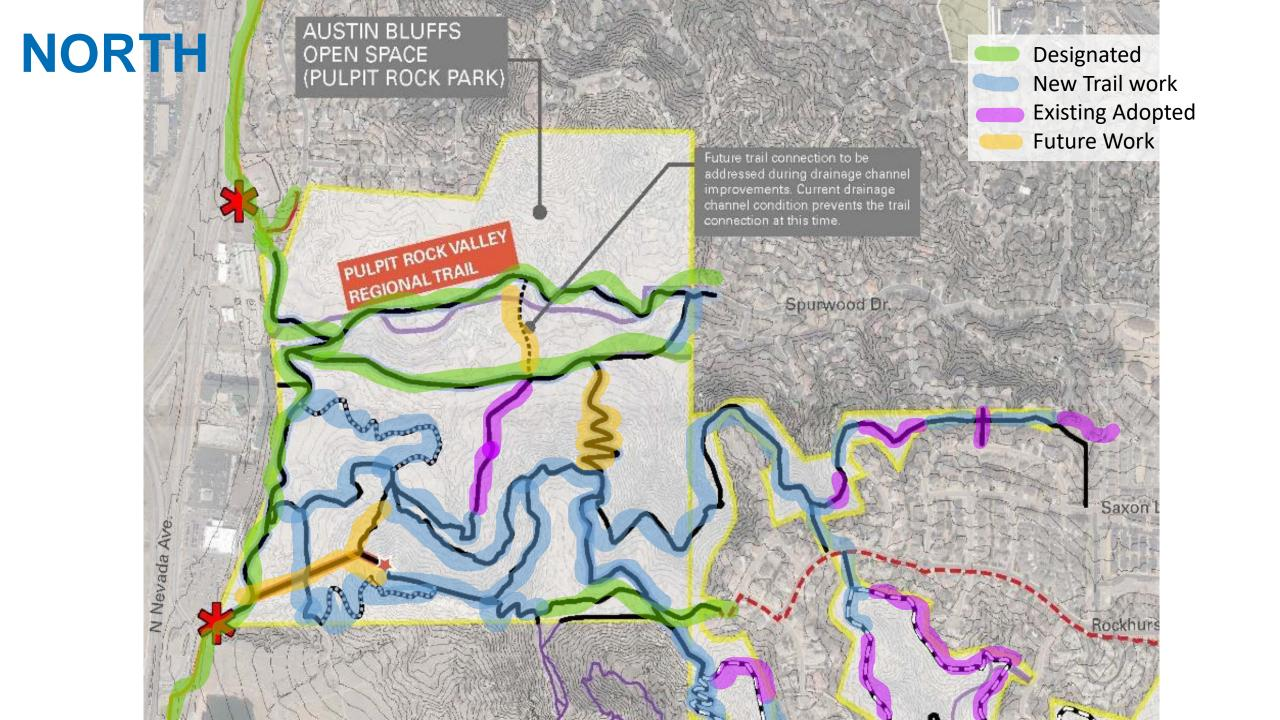


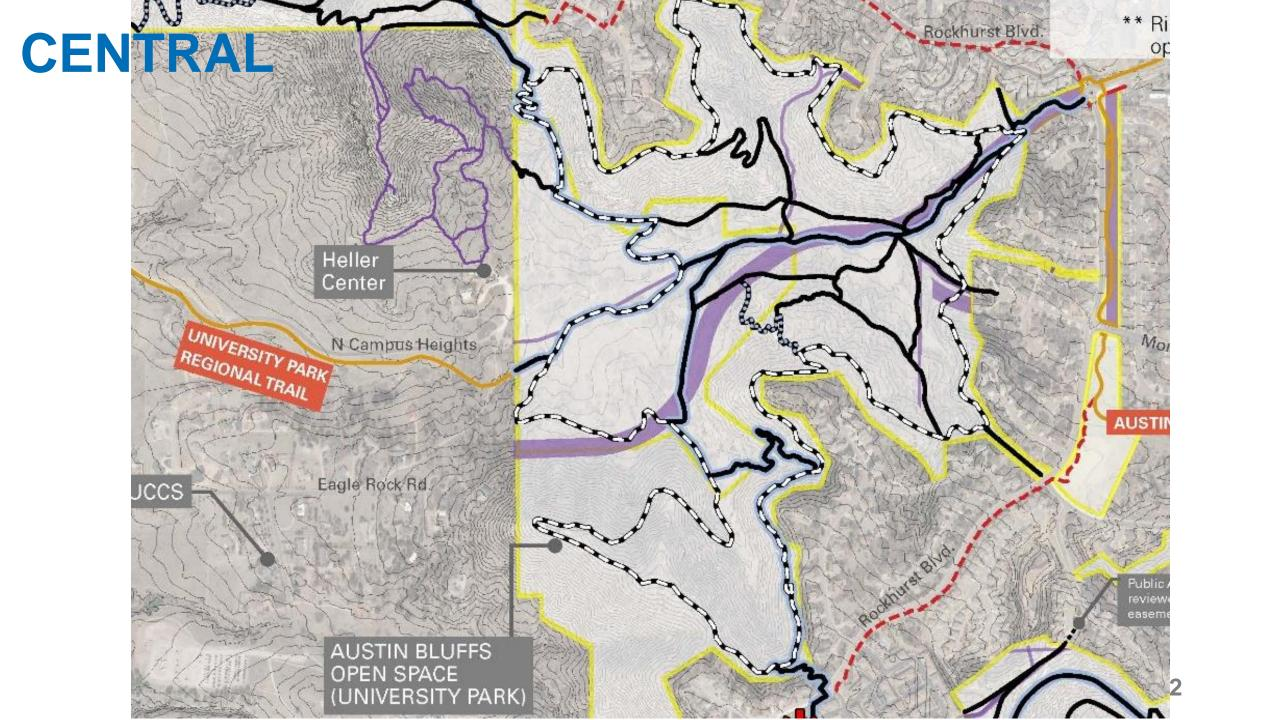


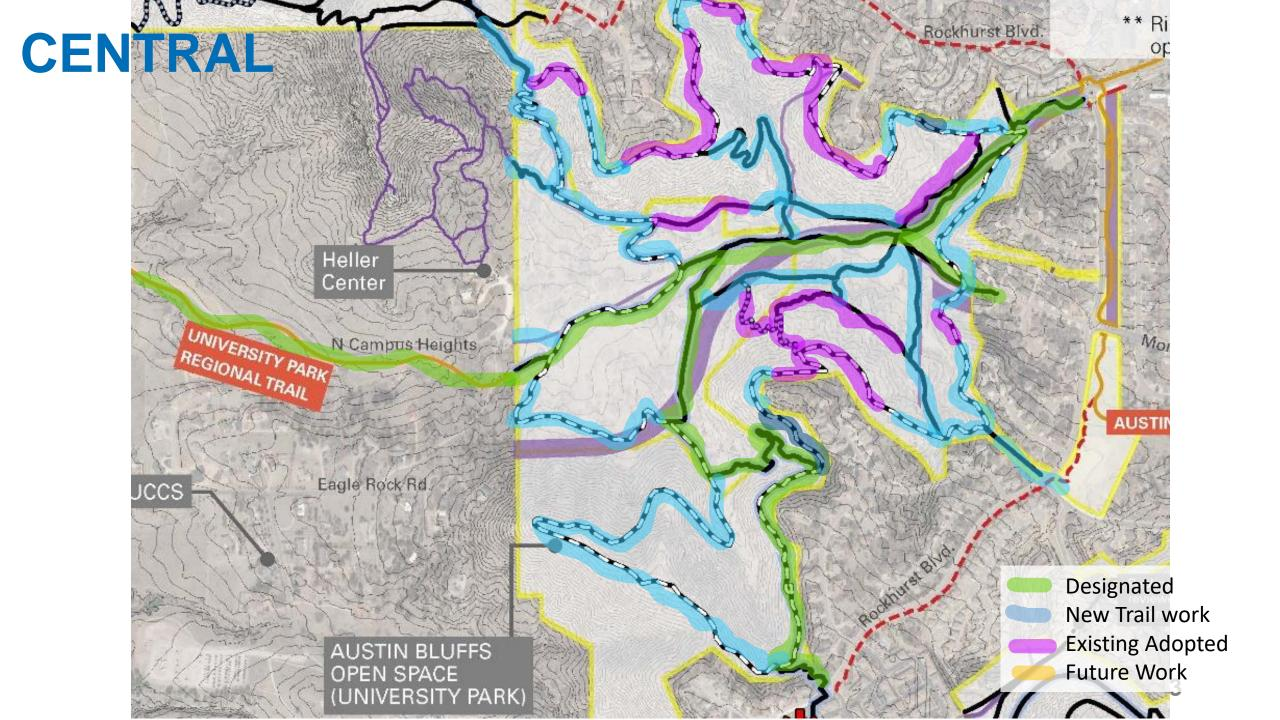


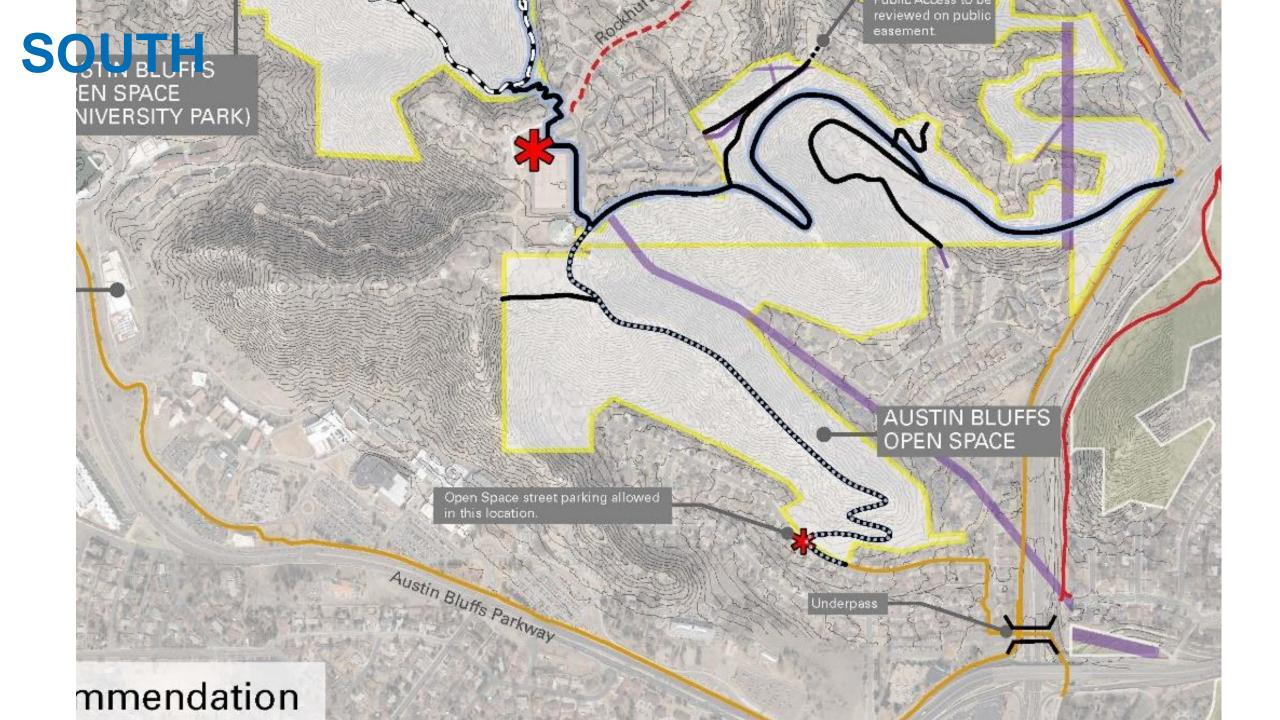


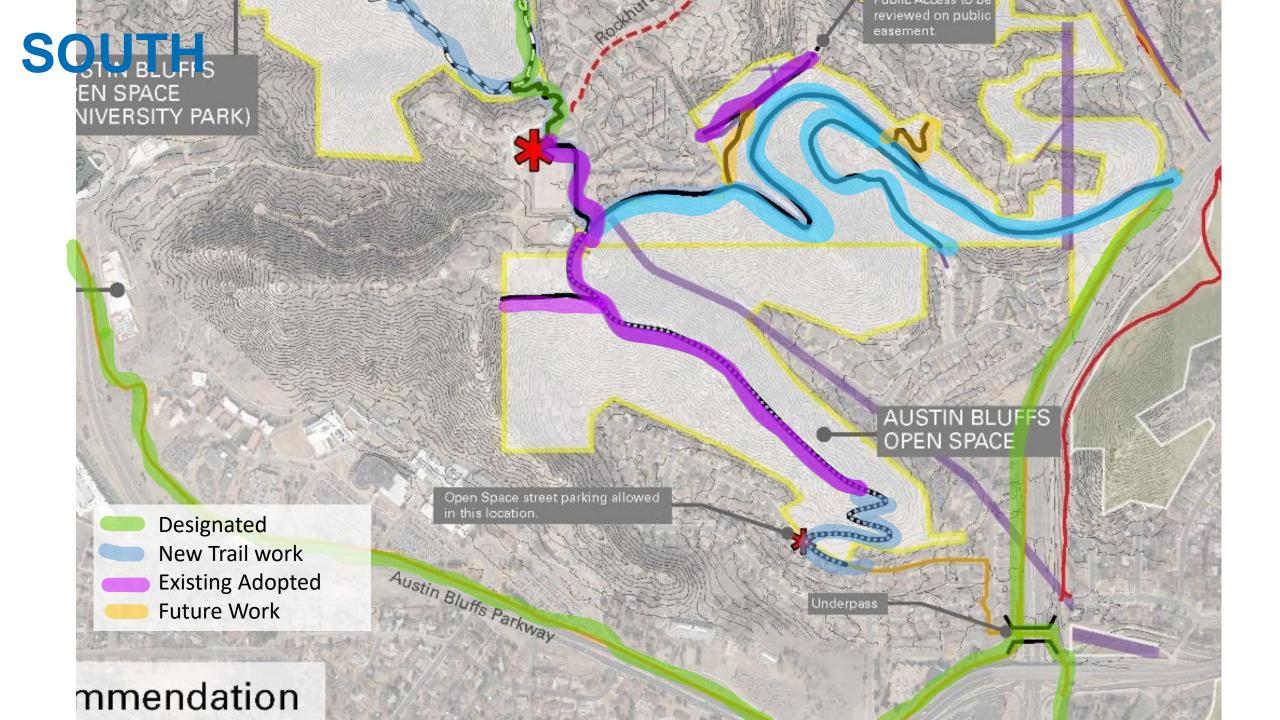














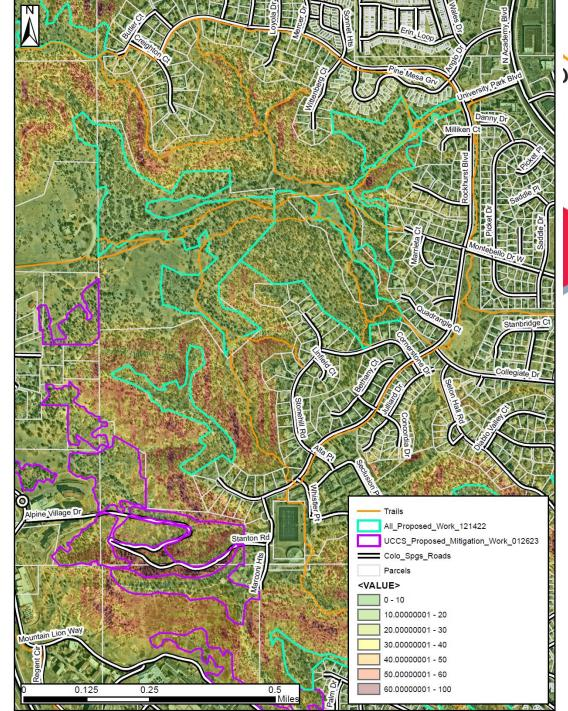








- Expanding on work done by City Fire and City Forestry since 2013
- 8 acres completed in Spring in 2023
- Planned treatment of 50-70 acres, working in concert with UCCS on their properties
- Upcoming work Funded by 2D TABOR Wildfire Mitigation



## **AUSTIN BLUFFS OPEN SPACE**

SPRINGS

OLYMPIC CITY US

600-Acre Open Space will be signed.

20+ mile trail system will be signed.

Trailhead kiosk will be considered as budget allows

Wayfinding benefits include:

- Sense of place
- Concise messaging
- Discourages social trails
- Improved navigation and user experience
- Critical for emergency and first responders
- Maintenance needs and reporting issues





## AUSTIN BLUFFS OPEN SPACE

#### **Trailhead work**

South Trailhead at Austin Bluffs Expansion

#### **Trail Development**

- Spine Trail completion (north and south segments)
- Enlightenment Hiking Only Trail at Pulpit Rock
- UCCS Trail Connectivity
- University Regional Tral Improvements

#### **Forest Management**

- Forest Restoration and Fuels Mitigation
- Collaboration with UCCS parcels

#### **Land Management**

- Friends Group Creation
- Site Specific Issues and Opportunities
  - Trail improvements and small reroutes
  - Rogue Trial Closures





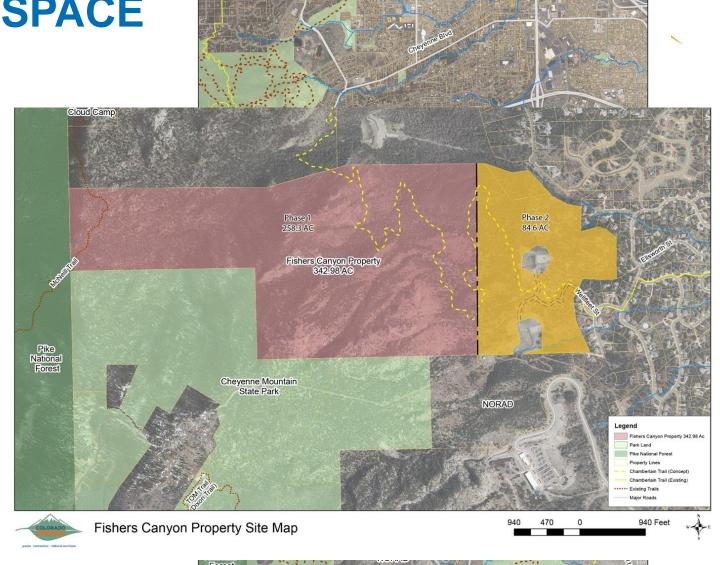
# FISHERS CANYON OPEN SPACE MASTER PLAN INTRODUCTION

COLORADO SPRINGS OLYMPIC CITY USA

Tops Working Committee

## FISHERS CANYON OPEN SPACE

- 342.98 acres adjacent to Cheyenne Mountain State Park
- Property was nominated for acquisition by the Trails and Open Space Coalition
- Last legal impediment to completing the Chamberlain Trail.
- Seamless Landscape scale conservation and recreational access
- 2-Phase Acquisition (Nov 2021/Mar 2022) from The Conservation Fund
- Purchase Price of \$4,000,000
- Land Water Conservation Fund grant award of \$1,250,000









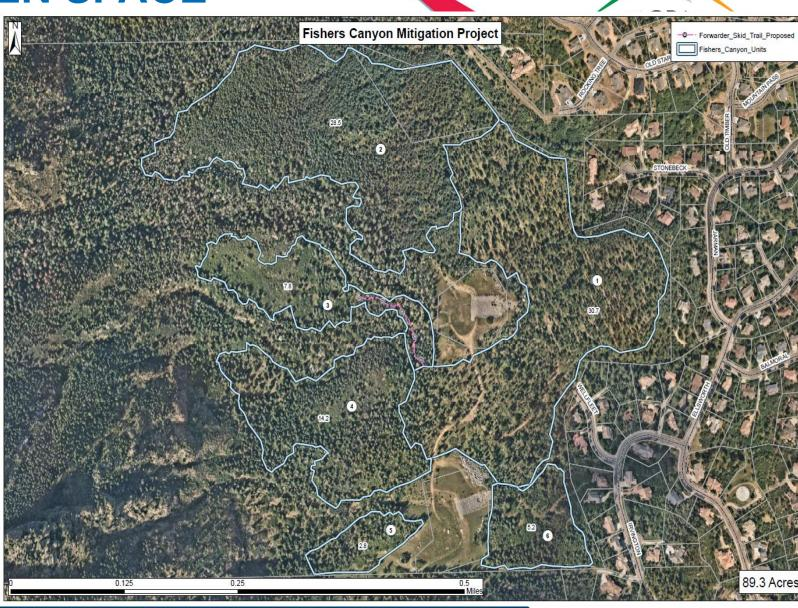
## FISHERS CANYON OPEN SPACE

- 89.3 Acres Treated
- December 2022 thru April 2023
- Wildfire Mitigation Committee #1 Priority
- Funded in partnership with TOPS, CSU, and the 2D TABOR Mitigation funds (\$510,000 project)
- Reduction of wildfire risk, improved habitat, protection of critical infrastructure, and erosion prevention
- Additional grant requests for hand thinning in drainages, and invasive weed management in 2024/25.






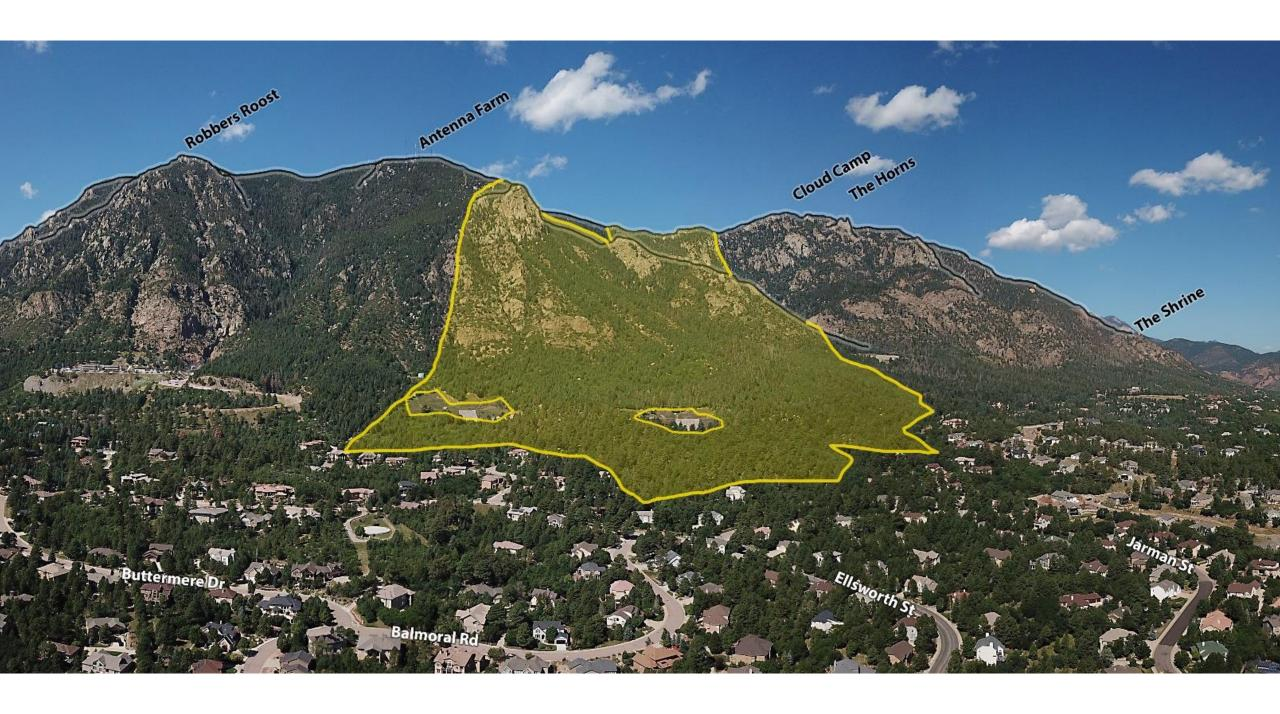




## FISHERS CANYON OPEN SPACE



























## PLANNING TEAM



#### CITY OF COLORADO SPRINGS

PARKS ADVISORY BOARD
PARKS, RECREATION AND CULTURAL SERVICES DEPARTMENT

#### STUDIO CAMPO

Project Management Open Space Planning, Conceptual Site Design, Recreation Planning, Master Plan Delivery, PR & Public Process LEAD: AMANDA JETER

#### **GEI CONSULTANTS**

Trail Design, Cultural, Natural Resource & Environmental Science
Management Planning, Wildfire Mitigation, Restoration Ecology & Engineering
LEAD: LUCY HARRINGTON

#### ATKINS ENGINEERING

Traffic Analysis & Trailhead Conceptual Design Support LEAD: WILL KERNS

#### STUDIO CAMPO

Role: Project Management, Open Space Planning & Public Outreach

#### FIRM HISTORY

Studio Campo is a full-service landscape architecture, engagement and planning firm, founded in 2019 in Denver, CO. The firm takes a research-driven approach with biodiversity and ecological stewardship as cornerstones of practice. The firm works on a wide range of projects including farms, parks and open spaces, education centers, and hospitality spaces. IAP2 facilitators and engagement strategists, Studio Campo is womanowned and certified as a MWBE and SBE with the City and County of Denver.

#### GEI CONSULTANTS

Role: Trail Design Planning, Wildfire Mitigation, Cultural & Natural Resource Management

#### FIRM HISTORY

GEI Consultants, Inc. (GEI) is comprised of professionals well-versed in habitat restoration, natural resources management, and environmental permitting. Our team specializes in collecting and interpreting highly technical data into restoration and mitigation plans, regulatory permits, and water quality improvement goals. Additionally, GEIs staff has worked on pre- and post- wildfire mitigation planning and implementation and sediment transport studies focused on erosion control and reduction.

#### ATKINS ENGINEERING

Role: Sub-consultant to GEI-Traffic Impact Study & Trailhead Conceptual Design

#### FIRM HISTORY

Atkins has a wealth of experience working with clients in Colorado, across the country and around the world to develop trail and multimodal infrastructure. Our trails team at Atkins is focused on healthy community design. We think that trails should connect people to key places, fresh food, and provide access regardless of neighborhood or income level. Trails provide an increased sense of community, active transportation/recreation, opportunities for storytelling, and education about community history.

## **APPROACH SUMMARY**




APPROACH STEPS	FISHERS CANYON EXAMPLE
1-Identify Opportunities & Constraints	Regional Trail Connections, Cheyenne Mountain - Steep topography w/ rocky outcrops, Mexican Spotted Owl Habitat, etc.
2-Select Appropriate Trail Design Standards & Best Practices	Sustainable design standards for steep slopes, specialized construction techniques, etc.
3-Identify User Group Needs & Desired Experiences	Parking at trailhead, pet station(s), interpretive signage, trash enclosure, neighborhood traffic issues, etc.
4-Create & Evaluate Trail Alignment Alternatives	Along with stakeholder & public input, key data on indigenous flora & fauna, trail planning team will use field recon time for conceptualizing a high-quality, sustainable trail system and conceptual Wellfleet trailhead design.

## PLANNING TOOLS



#### **ANALYSIS & VISUALIZATION TECHNOLOGY**

The team is able to quickly combine a 3D model of the of the project site with GIS data such as soils data, slope analysis, aspect plant communities, nesting sites, surrounding park data, and roads. Proposed trail locations can be added to this 3D model to illustrate potential opportunities and constraints.





3D Analysis Models



**Ecological & Cultural Surveys** 




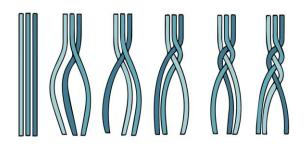
**Drone Photography** 

## ENGAGEMENT APPROACH



- Follow International Association of Public Participation (IAP3) best practices
- Identify decision-making
- Provide clear "windows" of public engagement
- Report on what we heard and how we are using input
- "Braid" technical information with community input into a synthesized plan





"Braiding Sweetgrass" as inspiration and metaphor for the plan process

## **ENGAGEMENT TACTICS**



- Convene coordination meetings with Staff, TOPS Working Committee, Stakeholder Action Committee (SAC).
- Organize Focus Groups to discuss key issues with representatives from varied perspectives (e.g., PRCS Staff, Medicine Wheel Trail Advocates, NORAD, Cheyenne Mountain State Park, Homeowner's Association, etc.).
- Invite youth participation focused on Cheyenne Mountain, Fort Carson and Harrison School District population (e.g., Youth Member of SAC).
- Meeting community where they are including piggybacking on existing events at PRCS Community Centers.
- Traditional public meetings with members of the consultant team to help answer technical questions.
- Online surveys that focus questions on what the public can weigh in on (e.g., open space values).
- Visualization and digital storytelling to help provide an experience of being on the site.



## WHERE ARE WE NOW?



**Task 1: Project Planning** 

**Task 2: Site Assessment** 

Task 3: Env. Survey

Task 4: Draft Master Plan

Task 5: Final Master Plan

### Next Three Months

- Cultural Survey
- Preliminary Environmental Survey
- Traffic Study
- Drone Photography

Field Work

## **Analysis**

- •3D Desktop Analysis
- Desktop Review Existing Documents
- •GIS Base Map Development
- •Recreation Analysis

- TOPS & PRAB Intro
- SAC Formation
- Focus Groups
- Online Survey
- Promoting project at existing community events
- Meetings with stakeholder groups

Engagement

## THANK YOU



Coloradosprings.gov/Fisherscanyon

