Parks, Recreation and Cultural Services



PR&CS Administration 1401 Recreation Way Colorado Springs, CO 80905

Agenda

Parks, Recreation and Cultural Services Advisory Board

Thursday, October 12, 2023	7:30 a.m.	1401 Recreation Way

How to call in to the meeting for citizens:

Please dial +1 (720) 617-3426 Conference ID: 695 126 813#

How to comment:

- For Citizen Discussion concerning items that are not on the agenda please email your comments to: PRCS-ParksAdvisoryBoard-SMB@coloradosprings.gov in advance of the meeting.
- For Agenda Items- Before the meeting, those who wish to comment should submit their name, telephone number, and the topic or agenda item for comment to PRCS-ParksAdvisoryBoard-SMB@coloradosprings.gov. If you are a participant in Microsoft TEAMs please use the chat function to indicate you would like to comment. If you have joined the meeting via conference call, please listen for your opportunity to comment. You will be called upon to comment using the last four digits of your telephone number. Please limit your comment to three minutes.

Call to Order

Citizen Discussion

Time for any individual to bring before the Parks and Recreation Advisory Board any matter of interest they wish to discuss that is not elsewhere on the agenda. Comments are restricted to three (3) minutes; you will hear an alarm when your time is up. Please contact PR&CS staff no later than the last Wednesday of the month prior if you wish to place a longer presentation on the agenda.

Approval of Minutes – September 14, 2023

Minutes are posted no later than 5:00 pm on the Tuesday before the meeting at: https://coloradosprings.gov/city-council/page/parks-and-recreation-advisory-board

Action Items

<u>Presentations</u> Blodgett Master Plan Update

<u>Staff Updates</u> Special Improvement Maintenance Districts Update David Deitemeyer

John Gebhart

Staffing Update

Board Business

<u>Adjournment</u>

Parks Advisory Board Update 12 October 2023





Presentation Goals...

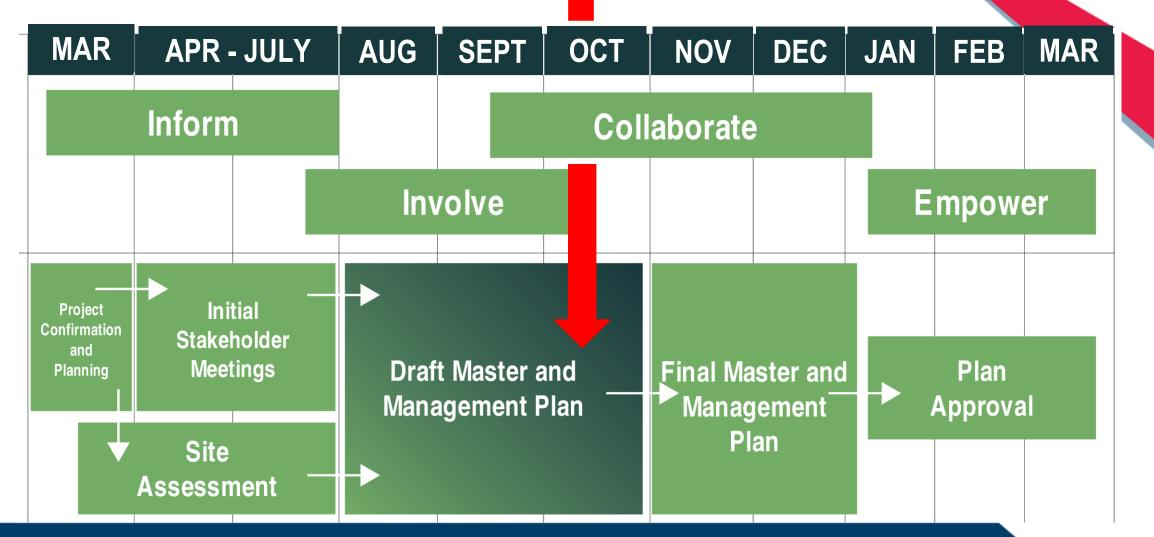
Establish a base of common knowledge about the site and public engagement to date.

- Site Assessment
- Public Engagement

Share Next Steps and the Schedule for TOPS WC and PA Board.

Where we are in the Process





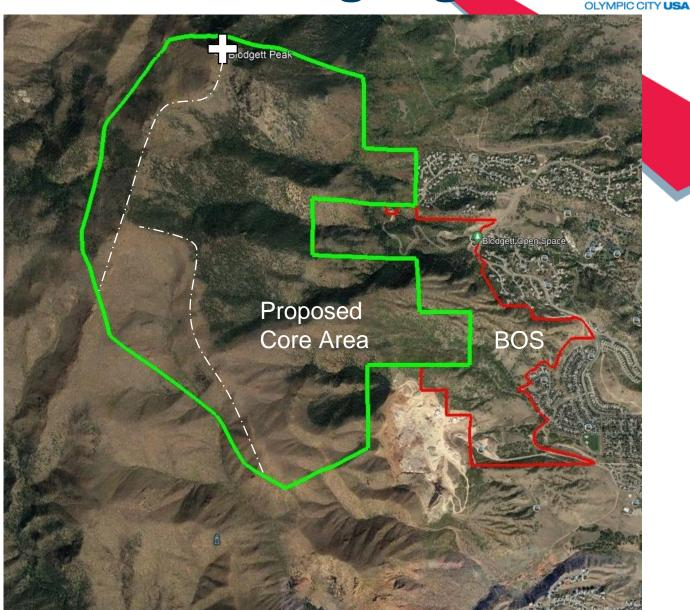
Blodgett Open Space MMP Givens



- The properties will be collectively named and managed as Blodgett Open Space. The South Blodgett Acquisition, Pikeview Frontage, and westernmost segment of the Peregrine Open Space properties are collectively within the Blodgett Open Space. The other uniquely acquired properties will remain named and signed Peregrine Open Space, Oak Valley Open Space, and Woodmen Valley Open Space for the purposes of this master plan.
- The City's Parks, Recreation and Cultural Services Department is legally responsible for design, maintenance, operations, and management of all resources for Blodgett Open Space.
 - The Master and Management Plan must conform to provisions in the Trails, Open Space and Parks Regulations Ordinances.
 - The Plan must honor conservation easements and utility easements currently in place.
 - The City Parks Department's stewardship and recreation decisions will be based on collected data, changing conditions, and industry best management practices.
- All decisions regarding USFS lands are under the jurisdiction of the U.S. Forest Service. The USFS lands interlocking property boundary and parts of their property including Blodgett Peak will be considered during this planning
 process.
- Decisions regarding sensitive and federally protected wildlife management, habitat and protection will be made with guidance from Colorado Parks and Wildlife (CPW).
- Many groups and individuals are interested in and encouraged to help develop the best possible Master and Management Plans; all voices will be equal in the decision-making process.
- Implementation of the Blodgett Open Space Master and Management Plan will occur as funding allows.
- The recommended Master and Management Plan will be submitted to the TOPS Working Committee for recommendation and to the Parks and Recreation Advisory Board for approval.


USDA USFS Pike Peak Ranger District Blodgett Peak Access Givens Highlights

- The USFS is participating in the Blodgett Open Space MMP to receive public input on a potential sustainable route to the summit of Blodget Peak.
- The USFS has not agreed to implement such a route. NEPA analysis and further planning would be required to consider a potential route.
- The FS cannot commit to decisions within the City's Blodgett Open Space Master and Management timeframe.
- The Blodget Peak FS Trail project is a low priority compared to the Wildfire Crisis Strategy and other higher priority work for at least the next 5 years, from 2023 through 2028.



Site Inventory and Assessment



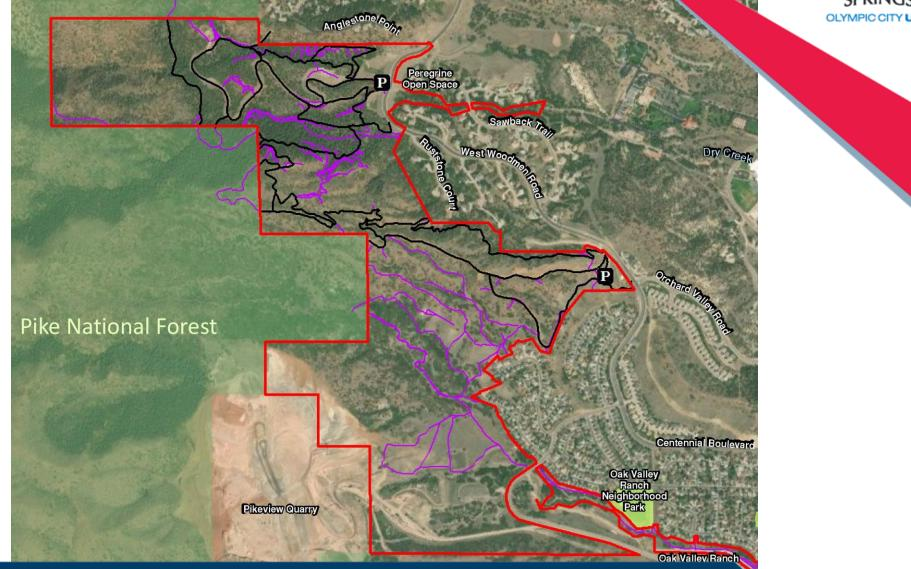


Existing Conditions



Legend





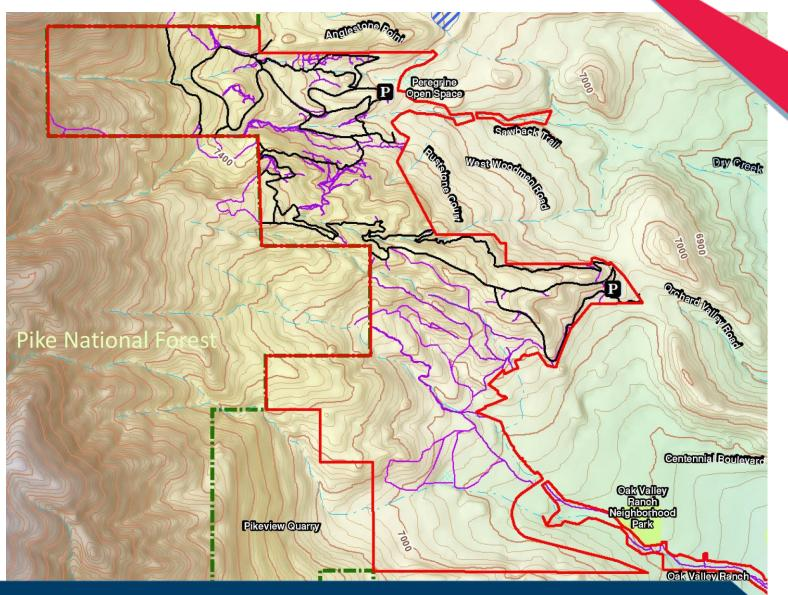
Elevation

COLORADO SPRINGS





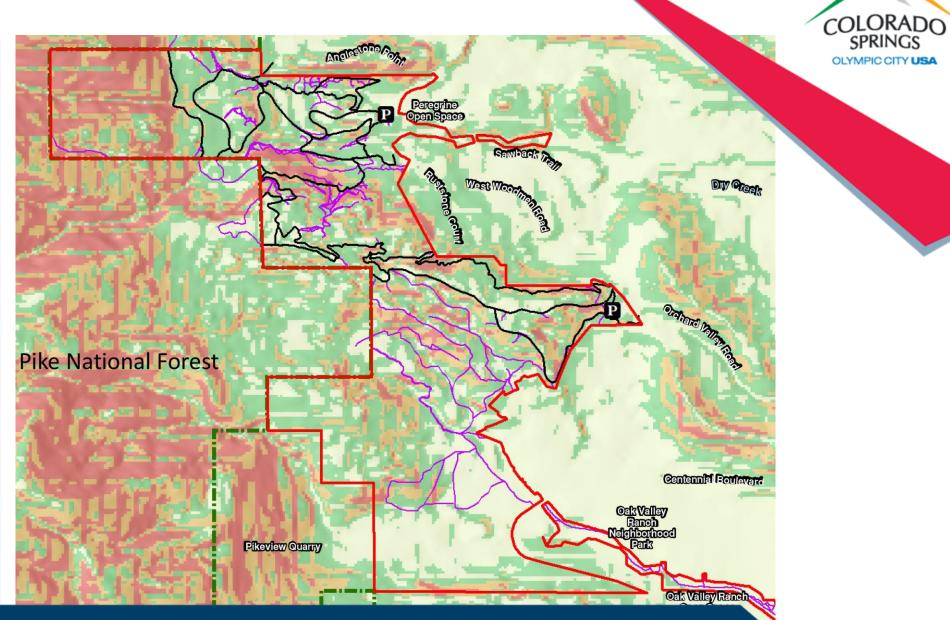
6500 feet



Slope







Aspect

Parking/Trailhead

Designated Trail Undesignated Trail

North (0-22.5)

Northeast (22.5-67.5)

South (157.5-202.5)

West (247.5-292.5)

North (337.5-360)

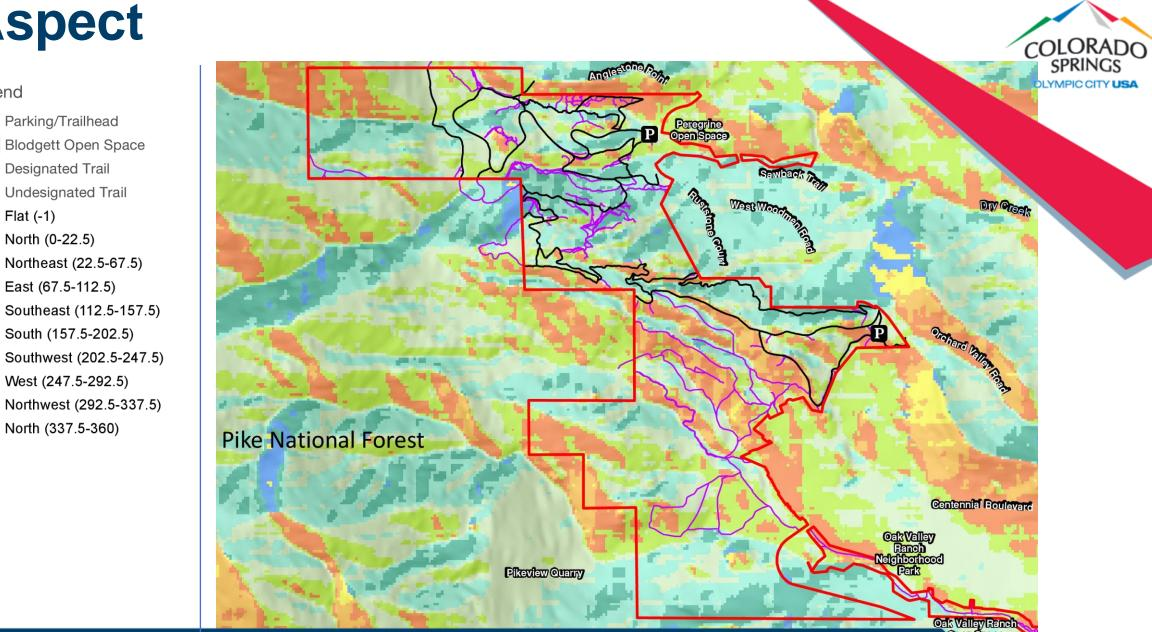
East (67.5-112.5)

Flat (-1)

Blodgett Open Space

Legend

Ρ



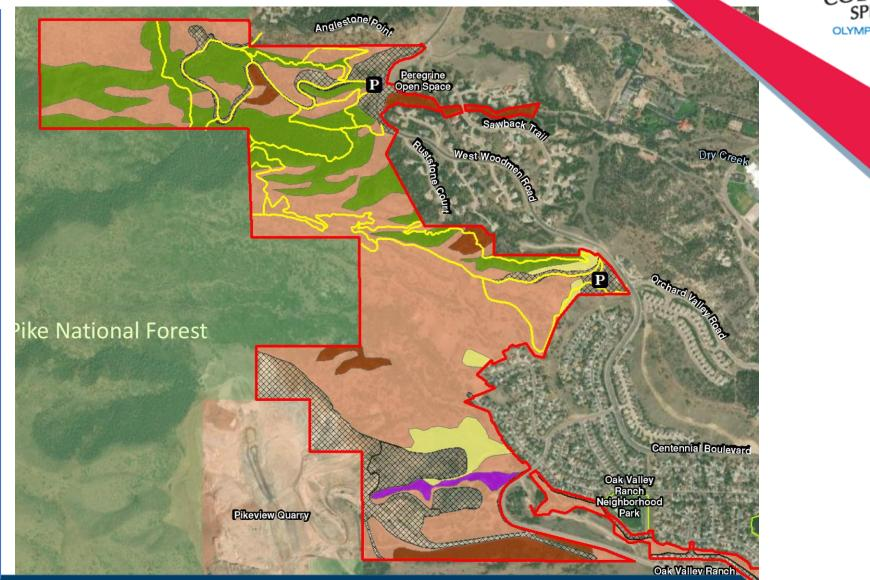
Blodgett Open Space Master and Management Plan

OD

Vegetation






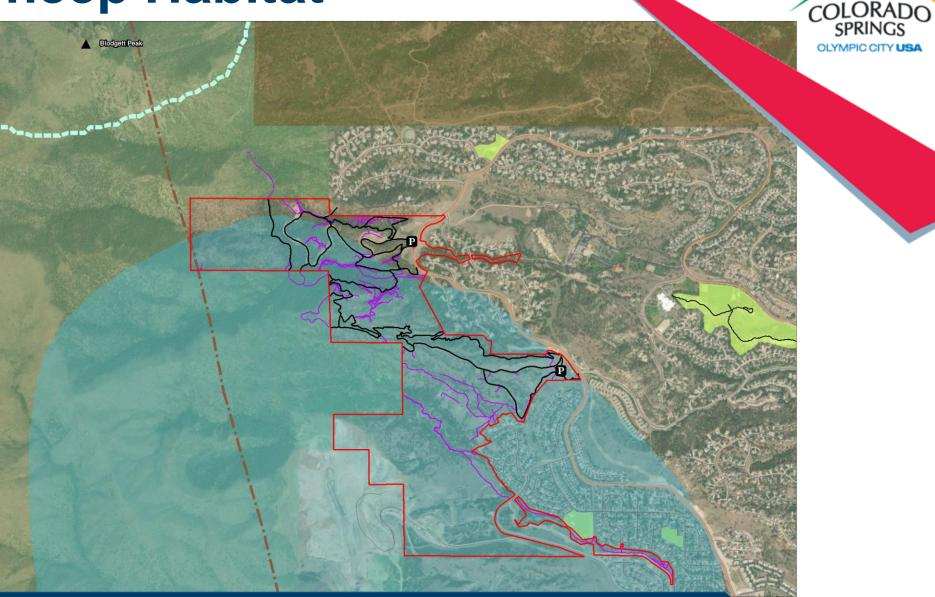


Bighorn Sheep Habitat



Legend

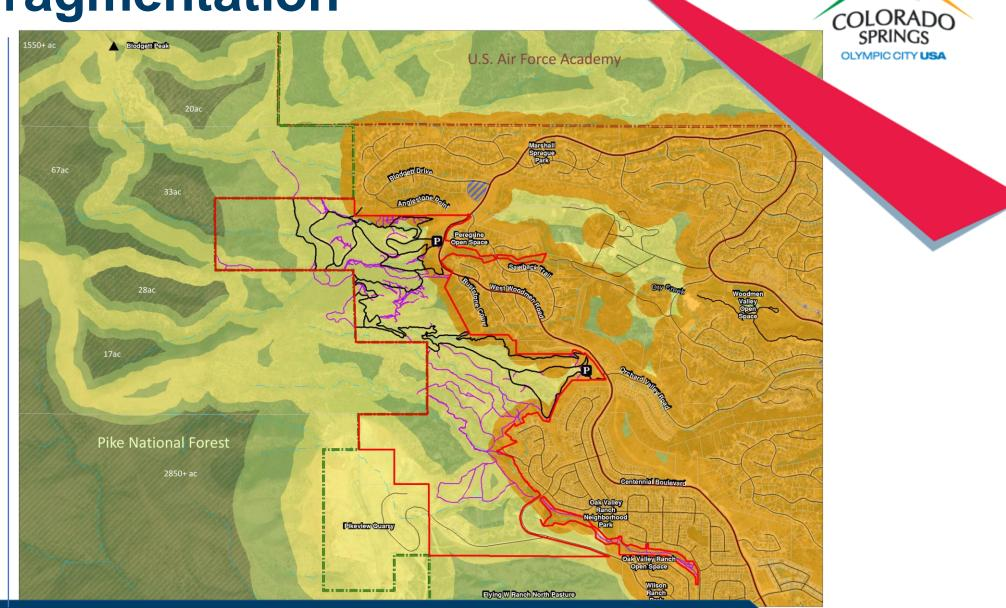




Habitat Fragmentation


Legend

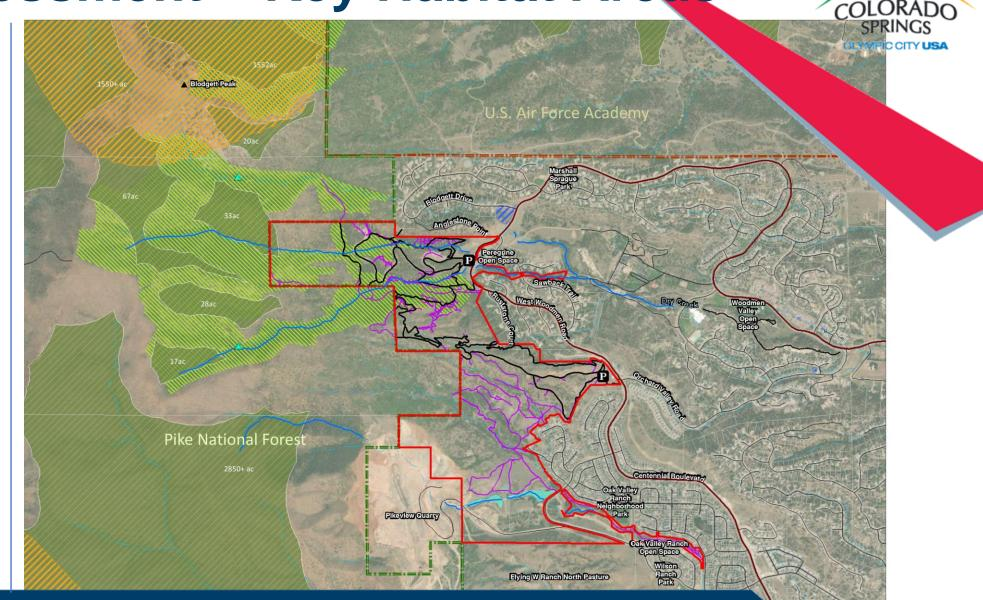




Site Assessment – Key Habitat Areas

Legend





Initial Public Engagement Findings





What We Have Hosted So Far...

State of the Outdoors (Industry Event) May 15th



Onsite Community Activity at South Trailhead May 20th Get Outdoors Event at Memorial Park June 3rd



Ute Valley Park & North Blodgett Trailhead Mornings June 9 & 10th

Blodgett Open Space Master and Management Plan

Public Engagement - to date



□ 761 Directly Engaged Citizens.

- Total number of community members reached included 150 people in-person and 611 individual responses from the online input opportunities.
- In person counts are based on the number of total dots on the board divided by the number of votes each person got (three yesses and two noes for a total of five votes per person).

□ Five In-Person Public Events.

- □ Three Online Project Surveys (General, Visual Preferences, Geo-based).
- □ Visual Preferences Boards both Online and In-Person Input.

Visual Preference Board Results





Blodgett Open Space Master and Management Plan



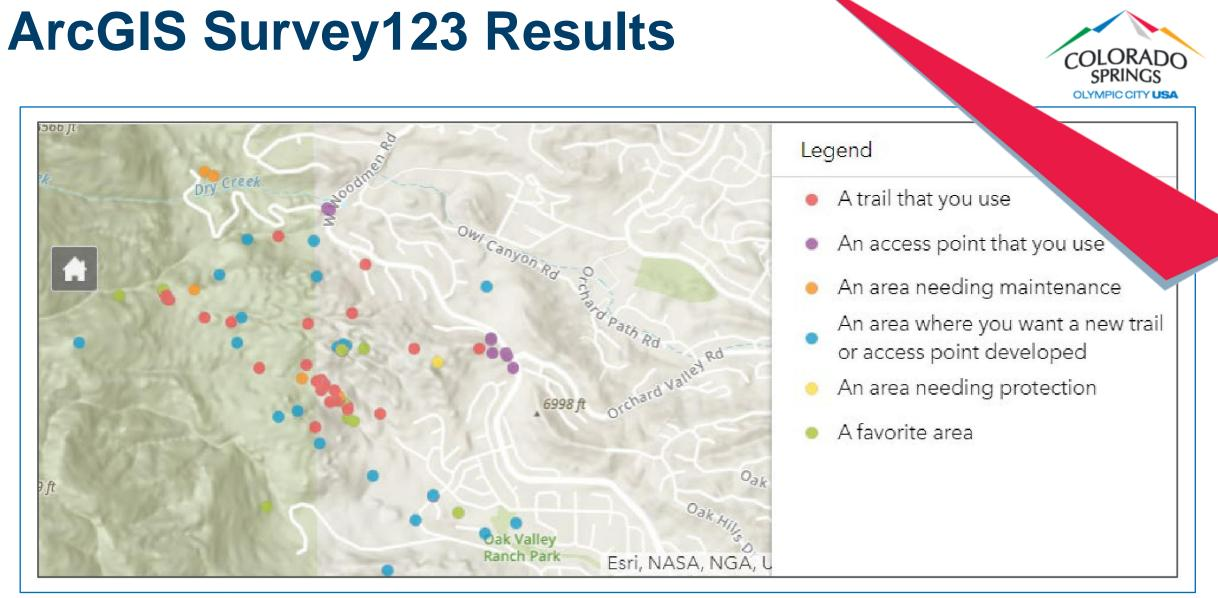
Visual Preference Board Results

lmage No.	Image Title	Yes Totals (All In Person	No Totals All (In	Yes Totals (Online	No Totals (Online	All Yes Totals	All No Totals
		Events)	Person Events)	Survey)	Survey)		
1	Accessible Trails for Other Power-Driven Mobility Devices	37	34	42	101	79	135
2	Bird and Wildlife Watching	15	2	51	14	66	16
3	Advanced Single-Use Mountain Biking Trails	57	4	132	23	189	27
4	Off-Leash Dog Area and On- Leash Trails	36	9	61	68	97	77
5	Volunteering	20	1	48	6	68	7
6	Multiuse Trails	54	1	133	4	187	5
7	Advanced Single-Use Hiking Trails	66	0	95	17	161	17
8	Chairlift on Adjacent Property to Upper Elevations	25	46	84	55	109	101
9	Picnic Areas and Shelters	17	10	34	31	51	41
10	Nature-based Playground	33	2	28	30	61	32
11	Restrooms	37	13	16	11	53	24
12	Habitat Protection	64	3	82	13	146	16
13	Winter Sports Trails	43	1	80	9	123	10
14	Paragliding and Hang-gliding Launch and Landing Sites	32	36	130	30	162	66
15	Visitor / Regional Trailhead / Interpretive Center	17	9	20	32	37	41
16	Adaptive Management	22	4	19	14	41	18
	Totals	575	175	1,055	458	1,630	633

Highest YES dot images

- Advanced Single-Use Mountain Biking Trails
- □ Advanced Single-Use Hiking Trails
- □ Multi-Use Trails
- □ Paragliding Launch and Landing Sites
- □ Habitat Protection
- **Highest NO dot images**
 - □ Accessible Trails for OPDMD
- No Clear Preference equal YES / NO dots
 - **Chairlift Access to Upper Elevations**
 - □ Off-Leash Dog Area
 - □ Visitor / Regional Trailhead / Interpretive Center Participants (407) were in favor of all other images.





Nearly 90% of the 107 participants skipped more than 3 questions.

General Survey Results

Preferred Experiences

- Views
- Trail Variety/ Challenging Terrain for all users
- Peaceful/Less Crowded
- Proximity to Home
- Access to USFS
- Wildlife Encounters
- Undeveloped/ Natural Landscape
- Hiking/Biking/ Trail Running

Anticipated Opportunities

- Preserving Natural Character, Pine Forest, drainages and wildlife habitat
- Paragliding Sites
- Additional Trails
- Connectivity: Sustainable Trails to Blodgett Peak, its ridgeline, Ormes Peak and to the surrounding neighborhoods

- Respondents' Concerns
- User Conflict/ Overcrowding
- Trail and General Maintenance
- Loss of Challenging Trails
- Erosion
- Lack of Enforcement (dogs, night activity, vandalism, litter, e-bikes, rogue trails, dirt bikes & ATVs)
- Dogs
- Uncertainty about Plan recommendations



General Survey Demographics

Respondents' visits range from daily to never with most visited twice a week to 3 times per month

More than ½ of the respondent's hike to top of Blodgett Peak. Accents range from 2/week to 3-8 /year

Respondent age evenly spread 19-65 years with 10% over 66 or under 18

Respondents predominately live in 80919 with representation from all regional zip codes

Nearly all participants (229) completed all the questions.

ArcGIS Survey123 Results

Preferred Experiences

- Views
- <u>Trail Variety/</u>
 <u>Challenging Terrain</u>
- Peaceful/Less
 Crowded
- BOS experience meets my needs
- Proximity to Home
- Access to USFS
- Wildlife Encounters
- Undeveloped/ Natural Landscape
- Hiking/Biking/ Trail Running

Anticipated Opportunities

- Preserving Natural Character and Pine Forest
- Signage
- New Trailhead and Parking
- Additional Biking Trails
- Paragliding Sites
- Additional Trails
- **Connectivity:** Sustainable Trail to Blodgett Peak, its ridgeline, Ormes Peak and surrounding neighborhoods



Nearly all participants (229) completed all the questions.

Respond<mark>ents'</mark> Concerns



- User Conflict/ Overcrowding
- Trail and General Maintenance
- BOS users traversing private property & neighborhood impacts
- Lack of Parking
- Loss of Challenging Trails
- Erosion
- Lack of Enforcement
- Dogs
- Uncertainty about Plan recommendations

22 August 2023 Community Work Session





Alternative Approaches



Trails are primarily for the land, not the people.

BOS Stats for Consideration



Existing Trails to stay	About 4.5 miles some sustainable trail, so	me need work OLYMPIC CITY USA
Closing social and system routes	About 12 miles	
New Sustainable Trails	Ranging from about 16-17 miles	
Trailheads	Three with parking & comfort amenities	



Public Preferences



Management

- 1.Enforcement (dogs, night activity, vandalism, litter, e-bikes, rogue trails, dirt bikes & ATVs)
- 2. Policy (e-bikes, adaptive management (muddy trail closures))
- 3. Maintain facilities, resources and trails
- 4.Concern with overcrowding

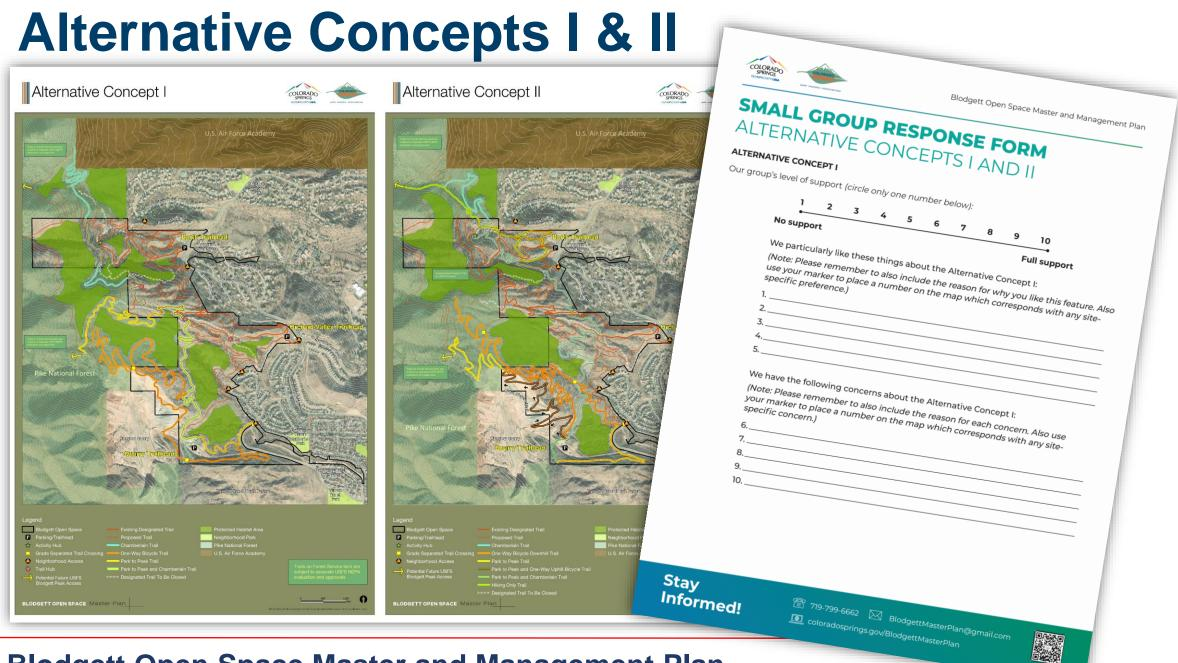
Recreation/Access

- 1.Single-use/directional trails for bikers and hikers
- 2.More technical mountain biking and hiking trails
- 3.Paragliding launch and landing sites
- 4.Add TH's & more Parking
- 5.Protect existing drainages, wildlife and wildlife habitat
- 6.Chairlift, off-leash area, Regional TH Center

USFS/CPW

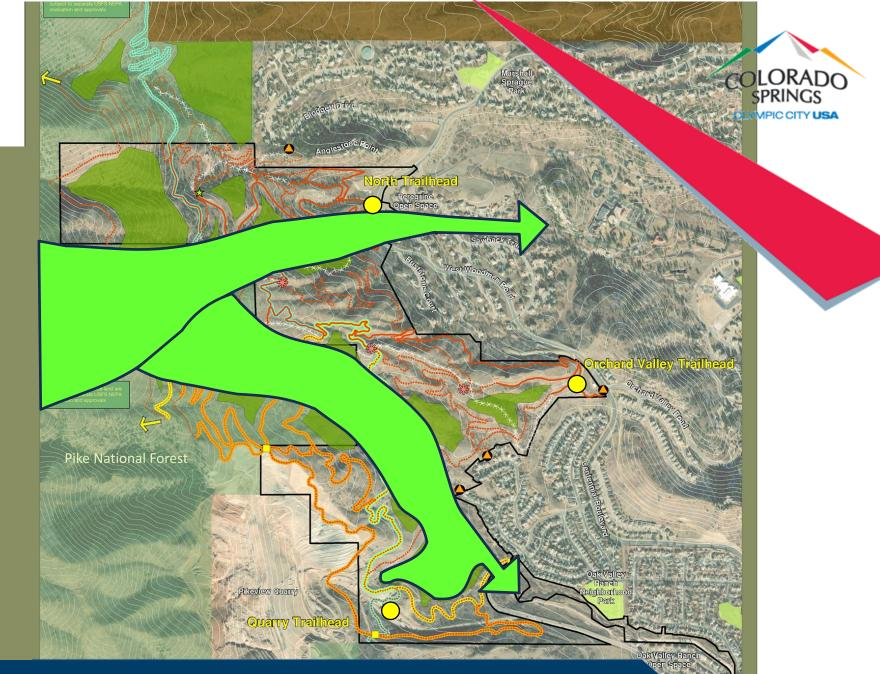
- 1.Sustainable and direct hiking trail to top of Blodgett with connections to Ormes Peak and the ridgeline
- 2. Sustainable multiuse trail to top of Blodgett with connections to Ormes Peak and the ridgeline

This is what we heard...



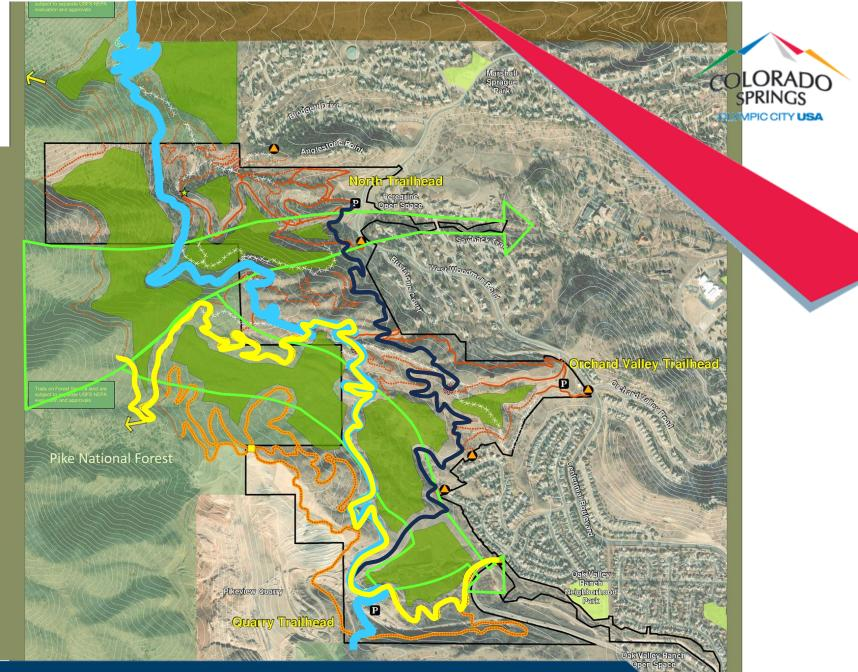
Alternative Concept I

- Blodgett Open Space
- P Parking/Trailhead
- 🛧 Activity Hub
- Grade Separated Trail Crossing
- Neighborhood Access
- 🗱 Trail Hub
- Potential Future USFS Blodgett Peak Access
- Existing Designated Trail
- Proposed Trail
 - ---- Chamberlain Trail
 - One-Way Bicycle Trail
 - Park to Peak Trail
- Park to Peak and Chamberlain Trail
- $\times \times \times \times$ Designated Trail To Be Closed
 - Protected Habitat Area
 - Neighborhood Park
 - **Pike National Forest**
 - U.S. Air Force Academy



Alternative Concept I

- Blodgett Open Space
- P Parking/Trailhead
- 🛧 Activity Hub
- Grade Separated Trail Crossing
- Neighborhood Access
- 🗱 Trail Hub
- Potential Future USFS Blodgett Peak Access
- Existing Designated Trail
- Proposed Trail
 - ---- Chamberlain Trail
- One-Way Bicycle Trail
- Park to Peak Trail
- Park to Peak and Chamberlain Trail
- $\times \times \times \times$ Designated Trail To Be Closed
 - Protected Habitat Area Neighborhood Park Pike National Forest
 - U.S. Air Force Academy



Alternative Concept II

Blodgett Open Space

- P Parking/Trailhead
- 🗙 Activity Hub
- Grade Separated Trail Crossir
- Neighborhood Access
 - Potential Future USFS
 Blodgett Peak Access
 - Existing Designated Trail
 - Proposed Trail
 - Chamberlain Trail
 - One-Way Bicycle Downhill Trail
 - Park to Peak Trail
 - = Park to Peak and One-Way Uphill Bicycle Trail
 - Park to Peak and Chamberlain Trail
 - Hiking Only Trail

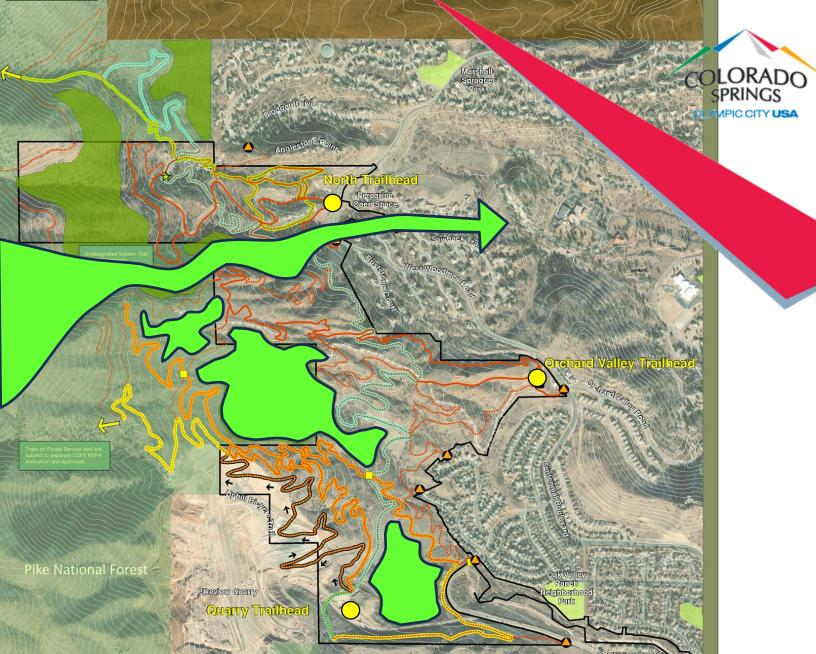
Protected Habitat Area

Neighborhood Park

Pike National Forest

U.S. Air Force Academy





Alternative Concept II

Blodgett Open Space

- P Parking/Trailhead
- 🗙 Activity Hub
- Grade Separated Trail Crossir
- Neighborhood Access
 - Potential Future USFS Blodgett Peak Access
 - Existing Designated Trail
 - Proposed Trail
 - Chamberlain Trail
 - One-Way Bicycle Downhill Trail
 - Park to Peak Trail
 - = Park to Peak and One-Way Uphill Bicycle Trail
 - Park to Peak and Chamberlain Trail
 - Hiking Only Trail

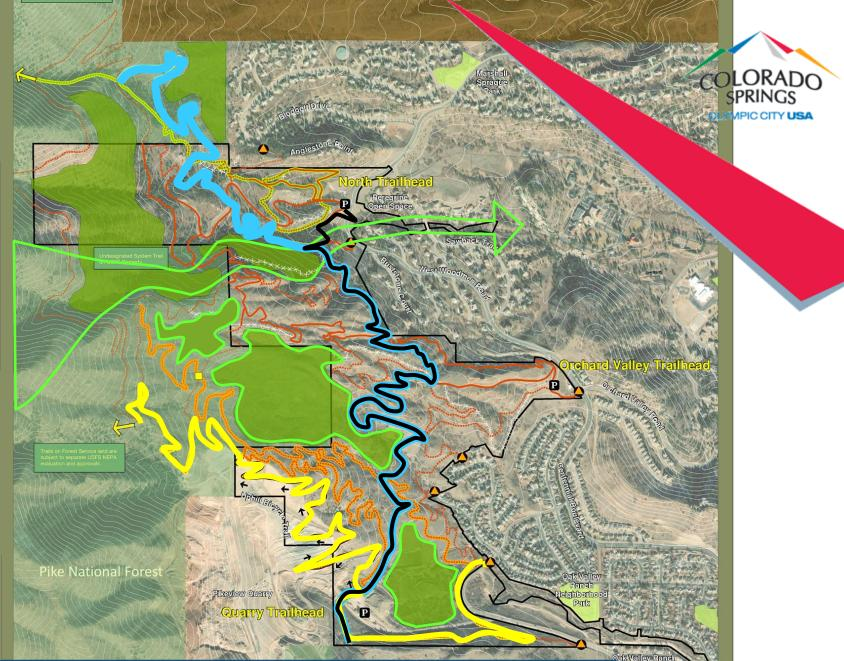
Protected Habitat Area

Neighborhood Park

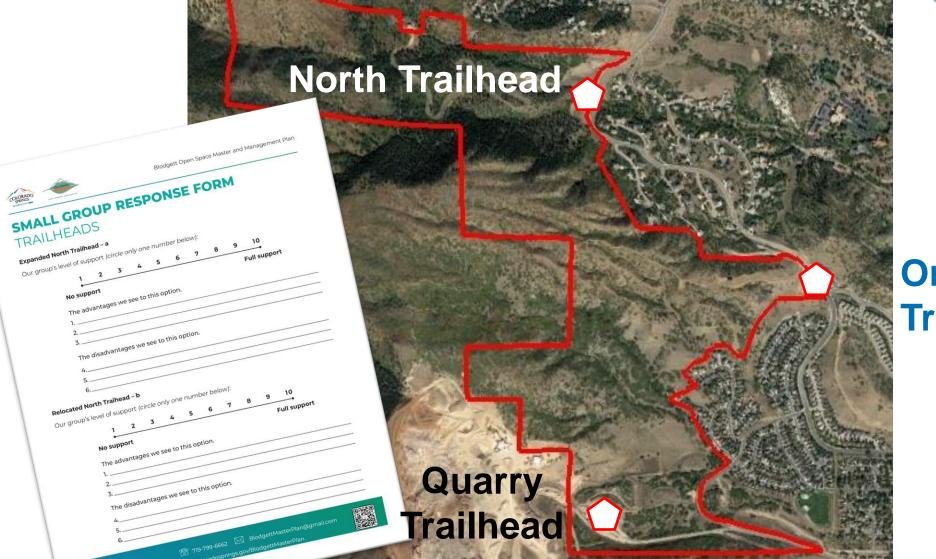
Pike National Forest

U.S. Air Force Academy



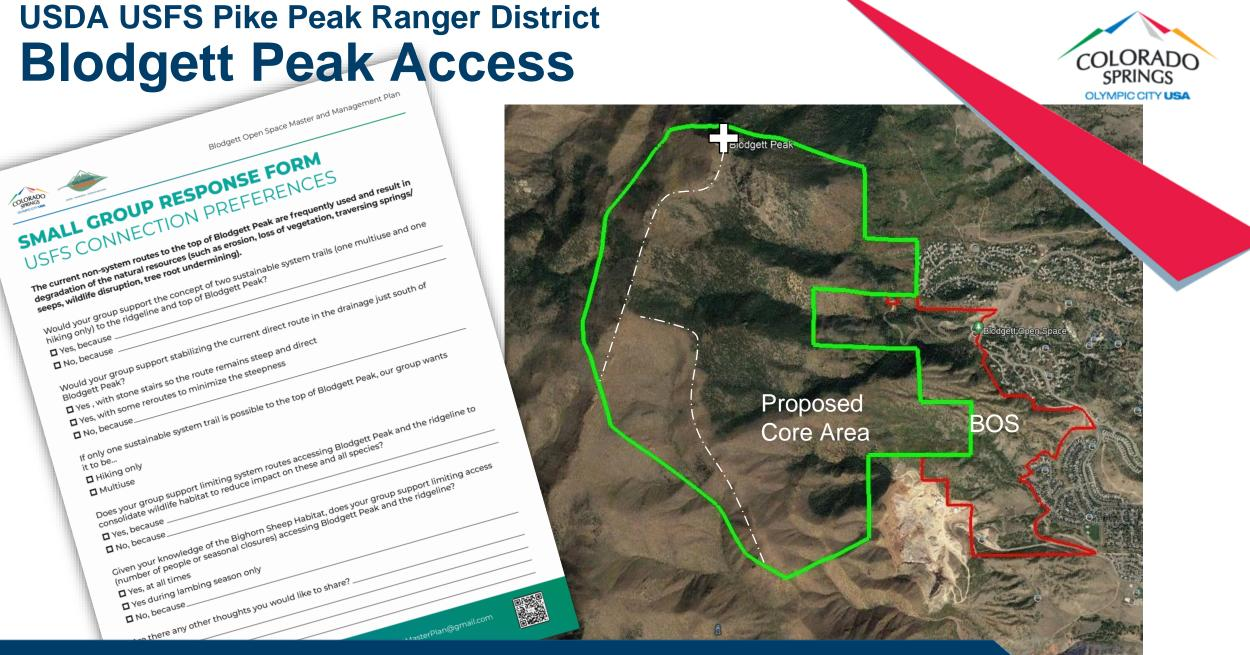


Trailhead Options





Orchard Valley Trailhead



22 August 2023 Community Work Session Summary of Community Input



Nearly all participants (112) completed all the small group activities and report out.

22 August 2023 Community Work Session Summary of Community Input

Highly Preferred Elements and Experiences

- Integrated and contiguous habitat protection areas
- Buffering neighborhoods from open space uses – trails and trailheads
- Wayfinding Signage
- Use Areas
 - Trail Hubs
 - Paragliding Sites
 - Dog run area

- Trails
 - Use Designated Trails
 - Uphill bike only
 - Downhill bike only
 - Hiking only

Trail Variety/ Challenging Terrain

- Trail Connectivity
 - North/South trail options
 - Chamberlain Trail higher in BOS
 - Surrounding neighborhoods
 - BOS Trail system optimization thru USFS lands
 - Sustainable Multi-Use Trail to Blodgett Peak, its ridgeline, Ormes Peak - Access to USFS lands
- Trailheads
 - Expand North and Orchard Valley
 - Add Quarry Trailhead



Concerns

- User Conflict Overcrowding
- Trail and General Maintenance

Lack of Enforcement

- Dogs off leash
- Nighttime nefarious activities
- Existing traffic and high speeds on Centennial and Allegheny
- Uncertainty about future USFS access and trail continuity

Key Highlights from August 22nd Event and Online Input as of 9.26.23

Event Feedback Results

- 112 People in Attendance with an estimated 14 Small Group Teams of 4-5 people provided feedback on the concepts presented. Some attendees left without participating in the small group sessions or left without handing in their forms. This is an estimate based on the input collected at the end of the evening.
- 14 Small Group Teams of 4-5 people provided feedback on the two concepts presented.
 - ✓ Out of 10 points, Concept 1's average level of support was 6.
 - ✓ Out of 10 points, Concept 2's average level of support was 7.

Online Survey Feedback Results as of 9.26.23 (Survey closes on October 8th)

- □ 35 Responses to date.
- Out of 35 respondents, only 3 fully support Concept 1.
- Out of 35 respondents, only 1 fully does not support Concept 2.
- Concept 1 currently has low levels of support; out of 10 points, the average is 3
- Concept 2 currently has high levels of support; out of 10 points, the average is 9

*More from the online results will be shared when the survey closes.



Trailhead Option Results

Trailhead Options Results from Event (out of 10 points total for support)

- ✓ Average level of support for Expanded North Trailhead A was 6
- ✓ Average level of support for Expanded North Trailhead B was 4
- ✓ Average level of support for Orchard Valley Trailhead was 8
- Average level of support for New Quarry Trailhead was 9

Trailhead Options Results from Online Survey (out of 10 points total for support)

- Average level of support for Expanded North Trailhead A was 7
- ✓ Average level of support for Expanded North Trailhead B was 5
- ✓ Average level of support for Orchard Valley Trailhead was 8
- Average level of support for New Quarry Trailhead was 9

North Trailhead A

North Trailhead B

Orchard Valley

New Quarry (South)







Key Highlights from August 22nd Event and Online Input as of 9.26.23

Online Survey Feedback Results as of 9.26.23 (Survey closes on October 8th) cont'd

USFS Preferences for sustainable systems to the top of Blodgett Peak:

- ✓ 4 preferred hiking only
- ✓ 31 Preferred multiuse
- ✓ 30 support the concept of two sustainable system trails to the ridgeline and the peak while 6 do not support that.


USFS Preferences for stabilizing the current direct route in the drainage just south of Blodgett Peak:

- ✓ 19 said yes with stone stairs
- 10 said yes with some reroutes
- ✓ 7 said no

USFS Preferences for support for limiting system routes accessing Blodgett Peak and the ridgeline to consolidate wildlife habitat to reduce impact on these and all species:

- ✓ 17 said yes
- 18 said no





Key Highlights from August 22nd Event and Online Input as of 9.26.23

Online Survey Feedback Results as of 9.26.23 (Survey closes on October 8th) cont'd

USFS Preferences for support for limiting system routes accessing Blodgett Peak and the ridgeline to consolidate wildlife habitat to reduce impact on these and all species:

- ✓ 17 said yes
- ✓ 18 said no

USFS Preferences for supporting limited access to Blodgett Peak and the Ridgeline for Bighorn Sheep:

- ✓ 21 said yes at all times
- 22 said yes during lambing season only
- ✓ 12 said no





Next Steps



Next Steps



4 October	7:30 am	TOPS Working Committee Update			
10 October	1:30 pm	SAC and Staff #5			
12 October	7:30 am	Parks Advisory Board (PAB) Update			
17 October	5:30 pm	Community Activity at Flying W Ranch – presentation of Recommended MMP and small group input activities			
Mid-Dec thru Mid-Jan online		Community Activity – review and comment on Draft Blodgett Open Space Master and Management Plan			
7 Feb 2024	7:30 am	TOPS Working Committee presentation of Recommended BOS MMP			
8 Feb 2024	7:30 am	PAB Presentation of Recommended BOS MMP			
6 March 2024	7:30 am	TOPS Working Committee recommendation to PAB on BOS MMP			
14 March 2024	7:30 am	PAB Action for approval on BOS MMP			

COLORADO SPRINGS PARKS AND RECREATION DEPARTMENT

PARKS, RECREATION AND CUTLURAL SERVICES ADVISOTY BOARD

Date:	October 12, 2023
Item Number:	Presentation Item # 1
Item Name:	Presentation of the Blodgett Open Space Master and Management Plan public process

SUMMARY:

Through an extensive public process, Staff and the consultant team (Tapis Associates) are engaged in the Blodgett Peak Open Space Master and Management Plan. The public process is approximately halfway completed with refinement of the plan alternative to be presented to the community in October.

PREVIOUS COUNCIL ACTION:

N/A

BACKGROUND:

Blodgett Open Space, located on the northwest side of Colorado Springs, consists of multiple parcels of Trails, Open Space and Parks (TOPS) program acquired land over the past 20 years. The original Blodgett Open Space was first acquired in 2001. In recent years, the City of Colorado Springs Parks, Recreation and Cultural Services Department (PR&CS) purchased additional land in 3 phases for the expansion of the open space. The most recent purchase on 153 acres occurred in the spring of 2021. The entirety of Blodgett Open Space comprises of 384 acres.

To establish a holistic new plan for the long-range development and management of Blodgett Open Space, the PR&CS selected Tapis Associates to lead and facilitate an Open Space Master Plan and a Maintenance Management Plan (Management Plan). The combination of these plans will guide efforts to develop improvements and appropriately manage the open space over the next 10 to 15 years to meet todays and tomorrows demands for the Colorado Springs Community and Pikes Peak Region.

The Blodgett Open Space has been used for passive recreation, including hiking, mountain biking and wildlife viewing. The open space also serves as a gateway to the Pike National Forest and several undesignated trails, including access to Blodgett Peak. With the increase in visitation, newly acquired properties, extensive development of rogue trails and an outdated master plan for the open space, the necessity for the comprehensive planning and resource oversight is critical.

The master and management plan for Blodgett Open Space seeks to create a balance between the need to protect and maintain the open space's historic and natural resource integrity with the need to serve the ever-expanding base of current and future users. At the start of this planning process, the City determined that natural/cultural resource management and public access could be most effectively balanced by managing the open space properties together. The properties are being collectively named and managed as Blodgett Open Space.

The master plan process began in April 2023 with the City working with a variety of technical experts to conduct baseline surveys of the property. Data was collected to inform the plan through a variety of methods including numerous site visits, an active stakeholder action committee, online surveys, in person meetings, and review of existing resource studies.

To help guide the planning process project givens were presented and adopted by participants of the community meetings. The givens identify those elements of the master and management plan that are not negotiable. They represent the responsibilities of the Parks, Recreation and Cultural Services Department and provide the parameters for the decisions that were made through the Blodgett Open Space master planning process.

From within this framework, master plan participants and the project team identified the key issues to be addressed throughout the process and established the project goals and guiding principles that served as the guidepost in the decision-making process for the master and management plan. Guiding principles will be developed on the management and stewardship of the open space through preservation of the natural and cultural resources, balancing wildlife with management practices, implementing a sustainable trail system, improving forest health, and developing partnerships.

As of October 1, the process has included six in person engagement opportunities and three project surveys. The engagement was used to introduce the project, understand and discuss the issues, challenges, opportunities, and possibilities within Blodgett Open Space as well as possible access to Blodgett Peak on forest service lands. The public had an opportunity to hear the cohesive summary of the feedback and initial trail system and trailhead concepts at the community work session on August 22, 2023. Attendees were asked to work in small groups, discuss the concepts and provide feedback. This information collected is shaping the final draft recommendations that will be presented at the October 17th public meeting.

The Blodgett Open Space Master and Management Plan will represent a significant collaboration between the planning team, staff, United States Forest Service, Unites States Air Force Academy, neighborhood HOA's, numerous partnership organizations and the general public. This master plan will guide the future of this important park resource for the next 10-15 years.

A comprehensive overview and presentation of the final draft Blodgett Open Space Master and Management Plan will be presented to the TOPS Working Committee and Parks Advisory Board in February 2024 and final consideration for March of 2024.

FINANCIAL IMPLICATIONS:

N/A

BOARD/COMMISSION RECOMMENDATION: N/A

<u>ALTERNATIVE</u>: N/A

RECOMMENDATION:

Presentation item only, no action necessary at this time.

PROPOSED MOTION:

Presentation item only, no action required at this time.

Attachments:

Blodgett Open Space Master and Management Plan presentation.

All public meeting material to date for the Blodgett Open Space Master and Management Plan, along with compiled comments received throughout the public process, can be reviewed at: www.coloradosprings.gov/BlodgettMasterPlan

PARTIES NOTIFIED OF THIS MEETING:

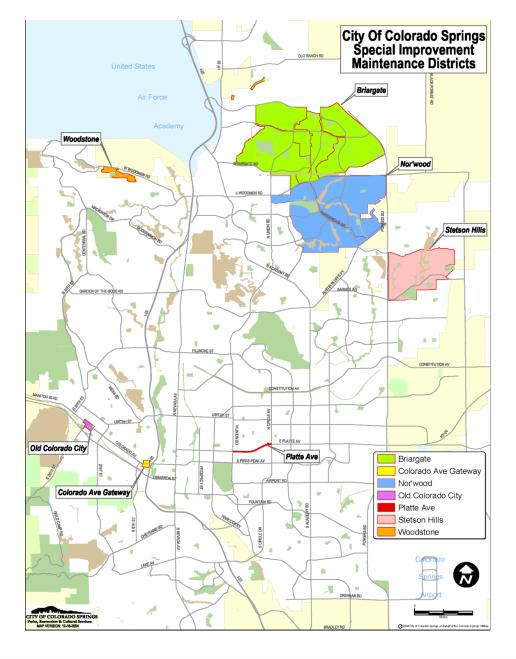
Participants of the Blodgett Open Space Master and Management Plan Process Blodgett Open Space Stakeholder Action Committee Project Partners Trails and Open Space Coalition TOPS Working Committee

SPECIAL IMPROVEMENT MAINTENANCE DISTRICTS



2023 DISTRICTS UPDATE

10/12/2023 John Gebhart – SIMD Administrator





THERE ARE SEVEN SPECIAL IMPROVEMENT MAINTENANCE DISTRICTS IN THE CITY:

BRIARGATE GID NORWOOD STETSON HILLS WOODSTONE OLD COLORADO CITY PLATTE AVENUE COLORADO GATEWAY





Special Improvement Maintenance Districts (SIMD's) are created by ordinance, and each has a citizen advisory board appointed by City Council.







The ordinances allow for the assessment of a mill levy on properties in each district for the maintenance of certain improvements on specified medians, rights of way and open space.



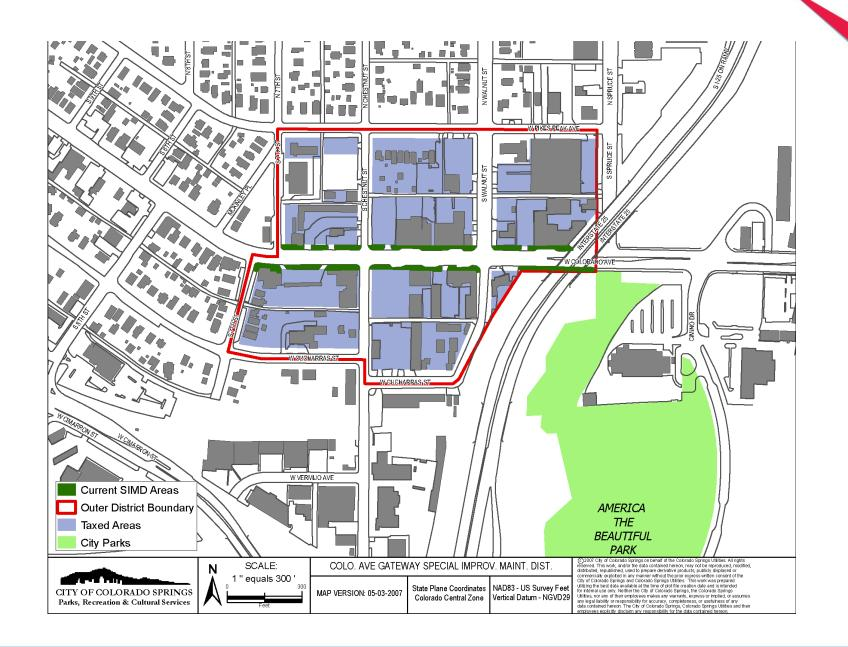








The management of these districts is administered by the PRCS Department. SIMD maintenance is conducted by a combination of full time and seasonal Park Maintenance staff and contracted services.





COLORADO AVE GATEWAY SIMD

COLORADO AVE GATEWAY



Created by Ordinance in 1988 2023 Revenues: \$5,155 Assessment: 1.009 mills

Maintenance responsibilities:

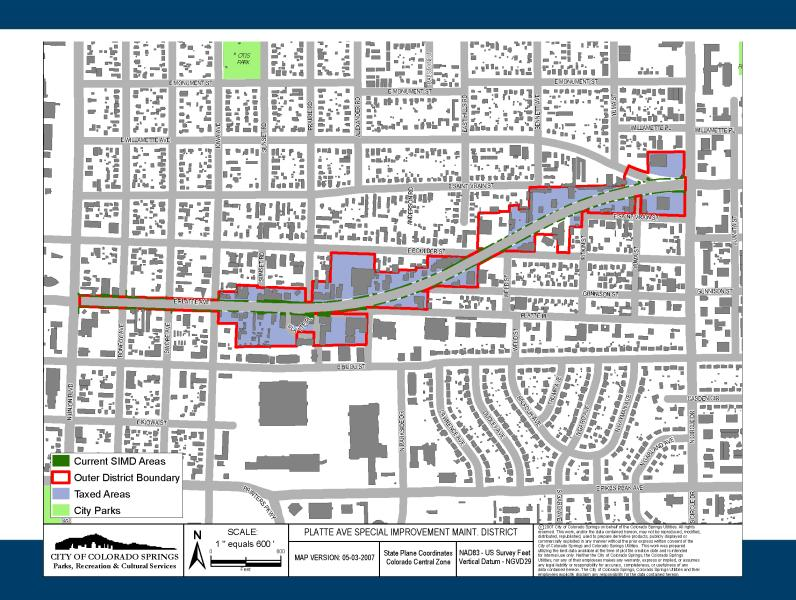
- Contract maintenance
- Streetscape trees, shrubs and landscape beds
- No irrigation
- Sidewalks and decorative lighting
- 2023 Projects: Solar Lighting





PLATTE AVENUE SIMD





PLATTE AVENUE SIMD

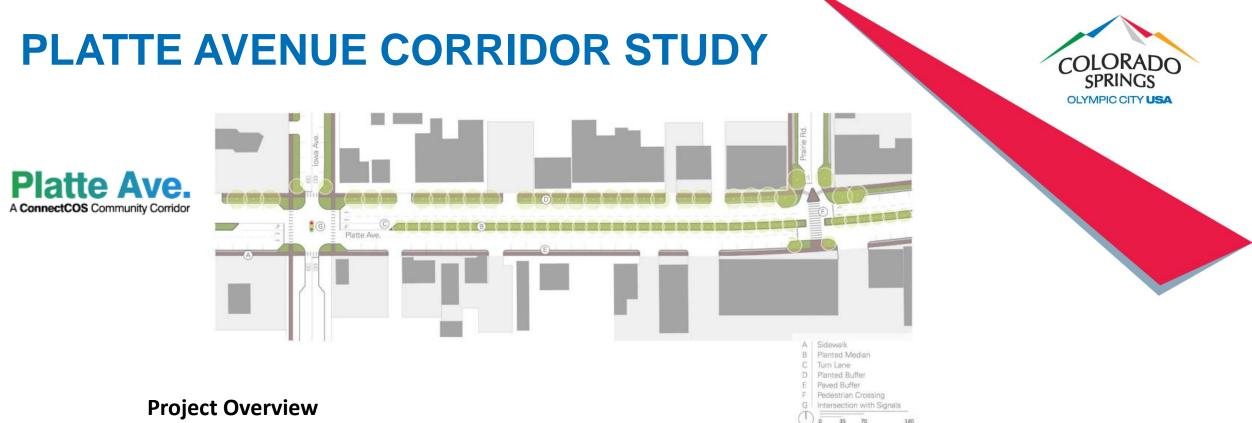




Created by Ordinance in 1989 2023 Revenues: \$11,087 Assessment: \$1.10 per lineal foot of frontage.

Maintenance responsibilities:

- Contract maintenance
- Medians and rights-of-way
- Irrigation
- Median landscape beds, street trees, sidewalks and decorative walls, tree plantings

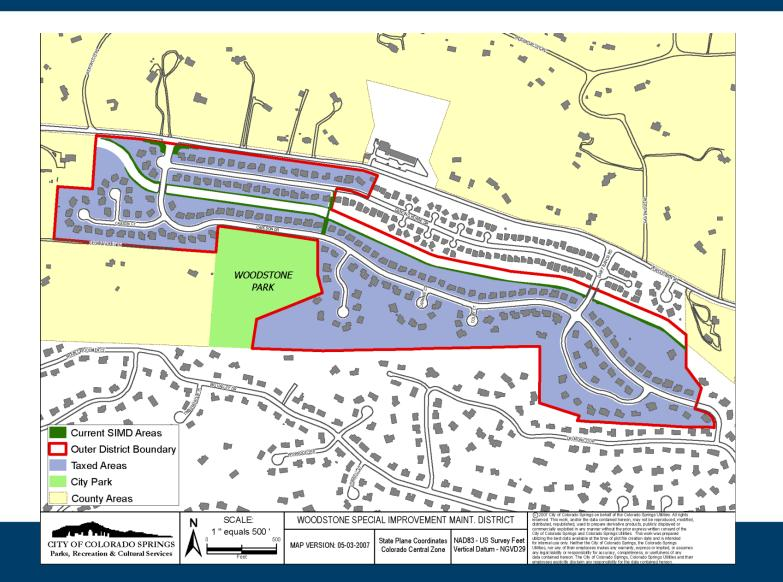


- Platte Avenue from Downtown east to Powers.
- Design / Analysis / Study Phase only, possible funding PPRTA.
- Knob Hill has the potential to become a new destination, potentially
 - accommodating new workforce housing and small-scale businesses. The overall intent to create a walkable environment to support the envisioned Arts District in Knob Hill.

PLATTE AVE SIMD

WOODSTONE SIMD





11

WOODSTONE SIMD



Created by Ordinance in 1986 2023 Revenues: \$24,716 Assessment: 3.615 mills

Maintenance responsibilities:

- Contract maintenance
- Turf, trees, shrubs, and landscape beds, signage, landscape lighting, fencing, foot bridge
- Sidewalk snow removal
- 2023 Projects: New electrical service, painting.





OLD COLORADO CITY SIMD





OLD COLORADO CITY SIMD









OLD COLORADO CITY SIMD



Maintenance responsibilities:

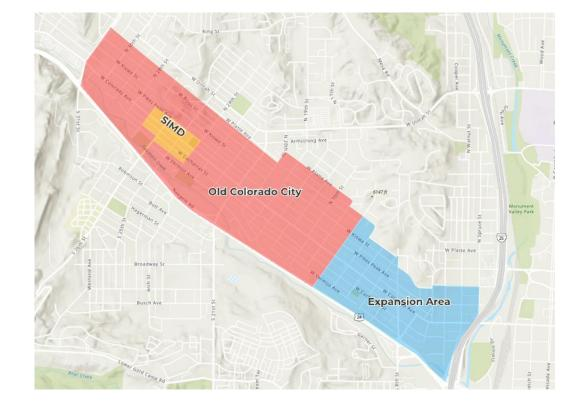
- One full-time maintenance technician and one part-time seasonal staff
- Historic District streetscape and rightsof-way
- Turf, trees, shrubs, landscape beds and planters
- Sidewalks, parking lots, fencing, benches, landscape lighting, signage and other amenities
- Sidewalk and parking lot snow removal
- 2023 Projects: Landscape bed improvements, Constant Irrigation Renovations.





OCC SPECIAL DISTRICT STUDY





WHAT'S NEXT?

SEPTEMBER/OCTOBER/NOVEMBER

- Engagement Forums, workshops, surveys
- Information gathering investments underway, planned
- Data analysis

NOVEMBER/DECEMBER

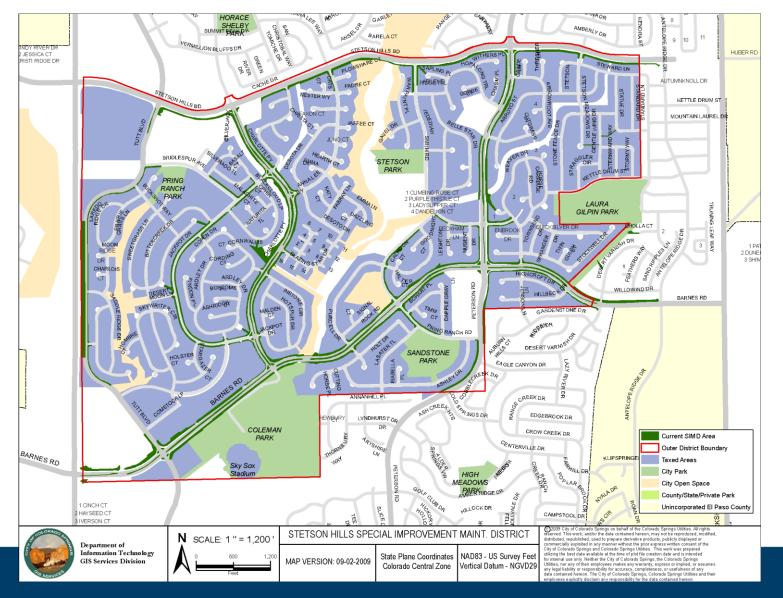
- Draft plan development
- Testing various assessments scenarios

JANUARY/FEBRUARY

- Test draft plan, recommendations with stakeholders
- Discussions with city on future partnership

OLD COLORADO CITY SIMD

STETSON HILLS SIMD



COLORADO SPRINGS

STETSON HILLS SIMD

COLORADO SPRINGS

Created by Ordinance in 1986 2023 Revenues: \$423,871 Assessment: 3.858 mills

Maintenance responsibilities:

- One full-time maintenance technician and two seasonal staff
- Medians, rights-of-way and open spaces
- Turf, trees, shrubs, landscape beds and native vegetation, contract mowing
- Fencing, landscape lighting and signage
- Trail and sidewalk snow removal
- 2023 Projects: Cedar fence replacement, landscape bed improvements, tree removals and replacements











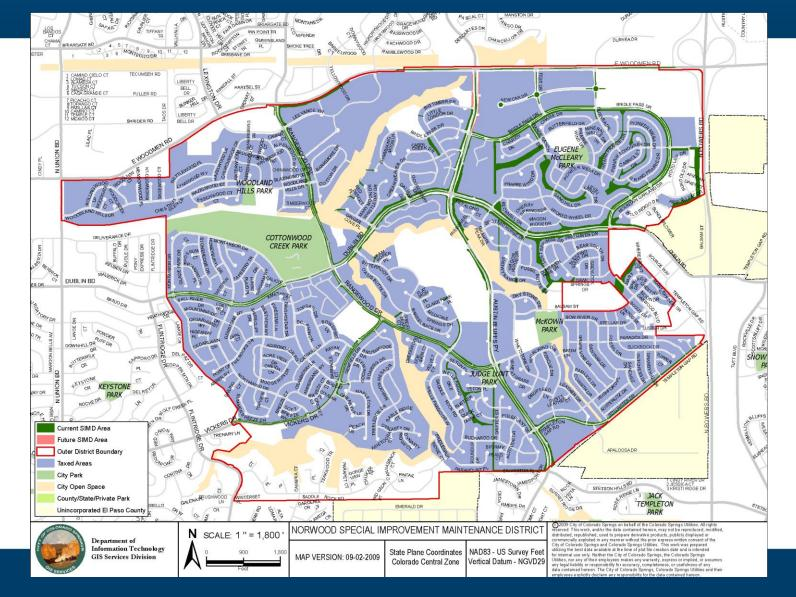




STETSON HILLS SIMD

NORWOOD SIMD





20

NORWOOD SIMD

Created by Ordinance in 1981 2023 Revenues: \$1,049,179 Assessment: 3.935 mills

Maintenance responsibilities:

- Two full-time maintenance technicians and two seasonal staff
- Medians, rights-of-way, neighborhood trails and open spaces
- Turf, trees, shrubs, fencing, signage, landscape beds and native vegetation, and other amenities.
- Trail and sidewalk snow removal
- 2023 Projects: entry monument xeric landscape improvements, tree removals.

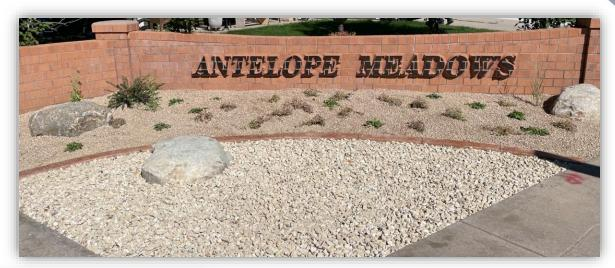




XERIC BED RENOVATIONS

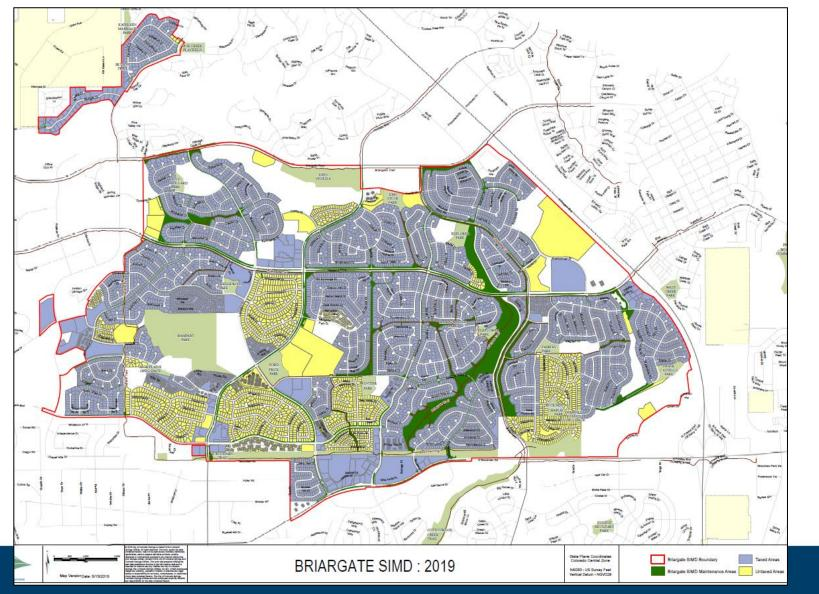








NORWOOD SIMD









Created by Ordinance in 1983 Assessment: 4.409 mills 2023 Revenues: \$1,988,982

- Four full-time maintenance technicians and eight seasonal staff
- Maintenance responsibilities: medians, rights-of-way, open spaces, a park and playground, volleyball court, turf, trees, shrubs, landscape beds, native vegetation, trails, walks, trail and sidewalk snow removal, landscape lighting, signage and other amenities
- 2023 improvements: Dynamic greenbelt, tree work, erosion control solution, turf to rock.









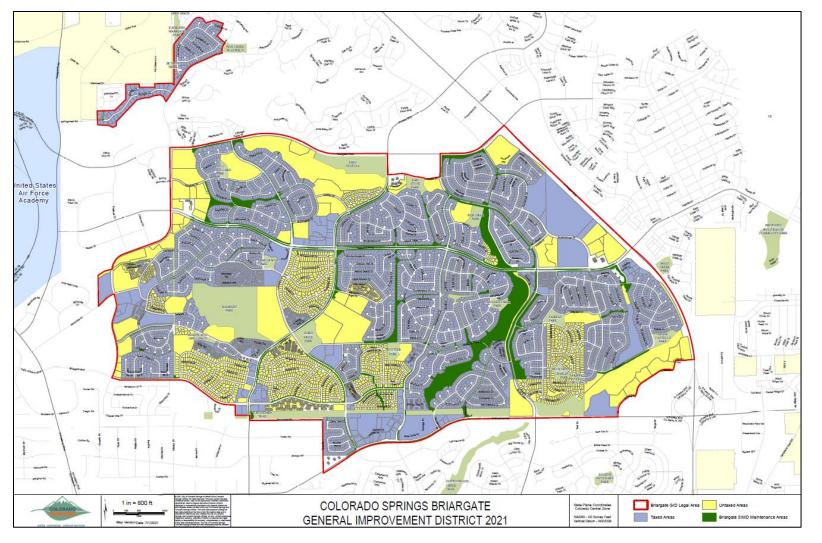
EROSION CONTROL PROJECT





CONCRETE CANVAS









SIMD / GID FUNDING COMPARISON



2023 SIMD/GID FUNDING COMPARISON

New GID	\$366,065,320	9942	4.409	\$1,613,982
UNTAXED PROPERTIES WITHIN GID BOUNDARY	\$94,250,850	2268	4.409	\$415,552
BRIARGATE SIMD	\$271,814,470	7674	4.409	\$1,198,430
SIMD/GID	TOTAL ASSESSED VALUATION	REAL PROPERTY SCHEDULE COUNT	CURRENT LEVY RATE	TOTAL REVENUE

BRIARGATE GID

SIMD CHALLENGES




- UTILITY BORING CONTRACTORS
- OTHER CONSTRUCTION IMPACTS SUCH AS 2C.













SIMD CHALLENGES



Colorado Proposition HH, the Property Tax Changes and Revenue Change Measure, is on the <u>ballot</u> in Colorado as a legislatively referred state statute on November 7, 2023.

- A "yes" vote supports making various changes to state property taxes and revenue limits, including:
 - reducing property tax rates;
 - allowing the state to retain and spend revenues that it would otherwise be required to refund to residents under the Colorado Taxpayer's Bill of Rights (TABOR);
 - creating a new, increased cap on state revenue, allowing the state to retain and spend additional revenue each year up to the Proposition HH Cap;
 - · allocating revenue to local governments to make up for decreased property tax revenues; and
 - creating a limit on local government property tax revenue.

A "no" vote opposes making changes to property taxes and state revenue limits.

Colorado Proposition HH



Election date November 7, 2023 Topic

Property and Taxes

Status On the ballot

Type Origin State statute State legislature

COLORADO PROPOSITION HH

SIMD CHALLENGES



- Aging infrastructure -20 year life cycle for irrigation systems – most past 30 years old!
- Staffing Challenges SIMD classifications, our employees tend to have to "where more hats"
- Hiring of seasonals and PT / FT Maintenance Workers is difficult











THANK YOU FOR YOUR TIME! QUESTIONS?

John Gebhart SIMD Administrator John.Gebhart@ColoradoSprings.gov