#### **Parks, Recreation & Cultural Services**

PR&CS Administration, 1401 Recreation Way, Colorado Springs, CO 80905



#### Agenda TOPS Working Committee

Wednesday, October 4, 2023 7:30 a.m. 1401 Recreation Way

How to call in to the meeting for citizens:

Please dial +1 (720) 617-3426 Conference ID: 494 055 957#

#### How to comment:

- For Citizen Discussion concerning items that are not on the agenda please email your comments to TOPSWorkingCommittee@coloradosprings.gov in advance of the meeting.
- For Agenda Items Before the meeting, those who wish to comment should submit their name, telephone number, and the topic or agenda item for comment to TOPSWorkingCommittee@coloradosprings.gov. If you are a participant in Microsoft TEAMs please use the chat function to indicate you would like to comment. If you have joined the meeting via conference call, please listen for your opportunity to comment. You will be called upon to comment using the last four digits of your telephone number. Please limit your comment to three minutes.

**Agenda Preview** Committee Chair **Announcements** Staff and Committee Committee **Approval of Minutes** Citizen Discussion Citizens **Action Items Presentation Items David Deitemeyer Blodgett Master Plan** Trail Projects Update **Emily Duncan** Citizen Discussion Citizens **Adjournment** 

# **TOPS Working Committee Update**

04 October 2023







#### **Presentation Goals...**

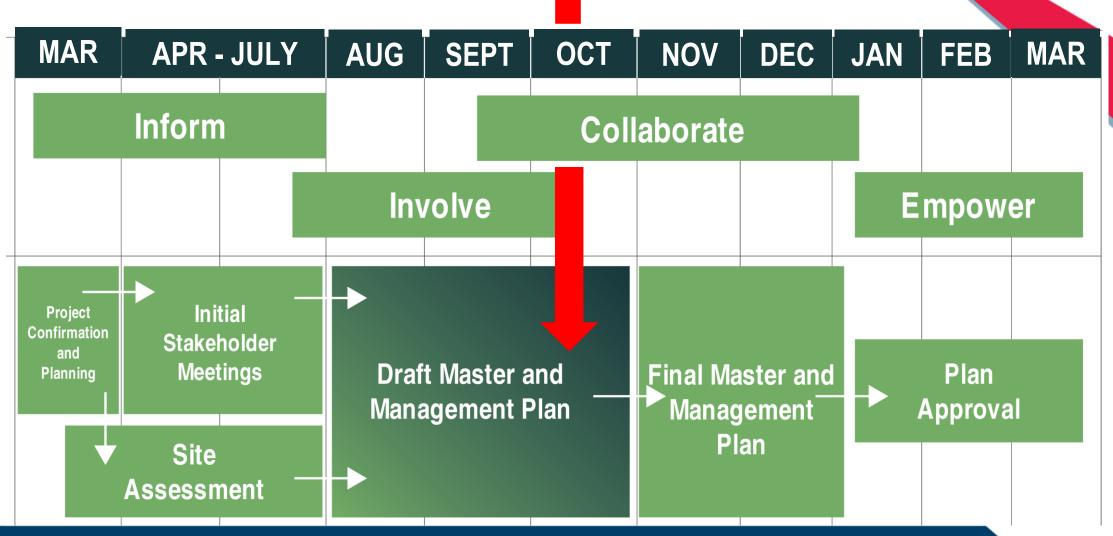
Establish a base of common knowledge about the site and public engagement to date.

- Site Assessment
- Public Engagement

Share Next Steps and the Schedule for TOPS WC and PA Board.

#### Where we are in the Process





#### **Blodgett Open Space MMP Givens**



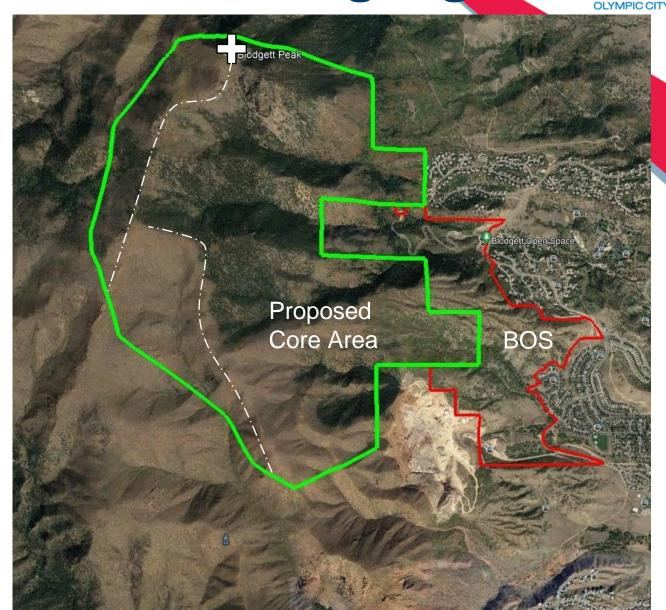
- The properties will be collectively named and managed as Blodgett Open Space. The South Blodgett Acquisition, Pikeview Frontage, and westernmost segment of the Peregrine Open Space properties are collectively within the Blodgett Open Space. The other uniquely acquired properties will remain named and signed Peregrine Open Space, Oak Valley Open Space, and Woodmen Valley Open Space for the purposes of this master plan.
- The City's Parks, Recreation and Cultural Services Department is legally responsible for design, maintenance, operations, and management of all resources for Blodgett Open Space.
  - The Master and Management Plan must conform to provisions in the Trails, Open Space and Parks Regulations Ordinances.
  - The Plan must honor conservation easements and utility easements currently in place.
  - The City Parks Department's stewardship and recreation decisions will be based on collected data, changing conditions, and industry best management practices.
- All decisions regarding USFS lands are under the jurisdiction of the U.S. Forest Service. The USFS lands interlocking property boundary and parts of their property including Blodgett Peak will be considered during this planning
  process.
- Decisions regarding sensitive and federally protected wildlife management, habitat and protection will be made with guidance from Colorado Parks and Wildlife (CPW).
- Many groups and individuals are interested in and encouraged to help develop the best possible Master and Management Plans; all voices will be equal in the decision-making process.
- Implementation of the Blodgett Open Space Master and Management Plan will occur as funding allows.
- The recommended Master and Management Plan will be submitted to the TOPS Working Committee for recommendation and to the Parks and Recreation Advisory Board for approval.

#### **USDA USFS Pike Peak Ranger District**

# **Blodgett Peak Access Givens Highlights**




- The USFS is participating in the Blodgett Open Space MMP to receive public input on a potential sustainable route to the summit of Blodget Peak.
- The USFS has not agreed to implement such a route. NEPA analysis and further planning would be required to consider a potential route.
- The FS cannot commit to decisions within the City's Blodgett Open Space Master and Management timeframe.
- The Blodget Peak FS Trail project is a low priority compared to the Wildfire Crisis Strategy and other higher priority work for at least the next 5 years, from 2023 through 2028.



# Site Inventory and Assessment





# **Existing Conditions**

#### Legend

P Parking/Trailhead

Blodgett Open Space

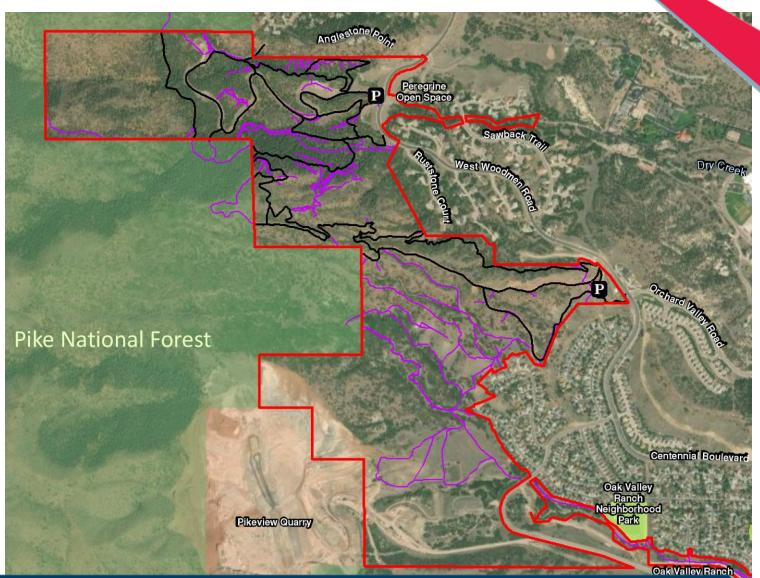
Designated Trail

— Undesignated Trail

Neighborhood Park

Pike National Forest

U.S. Air Force Academy





#### **Elevation**

#### Legend

P Parking/Trailhead

Blodgett Open Space

Designated Trail

Undesignated Trail

Neighborhood Park

Intermittent Stream

Intermittent Poond

Pond

Pike National Forest

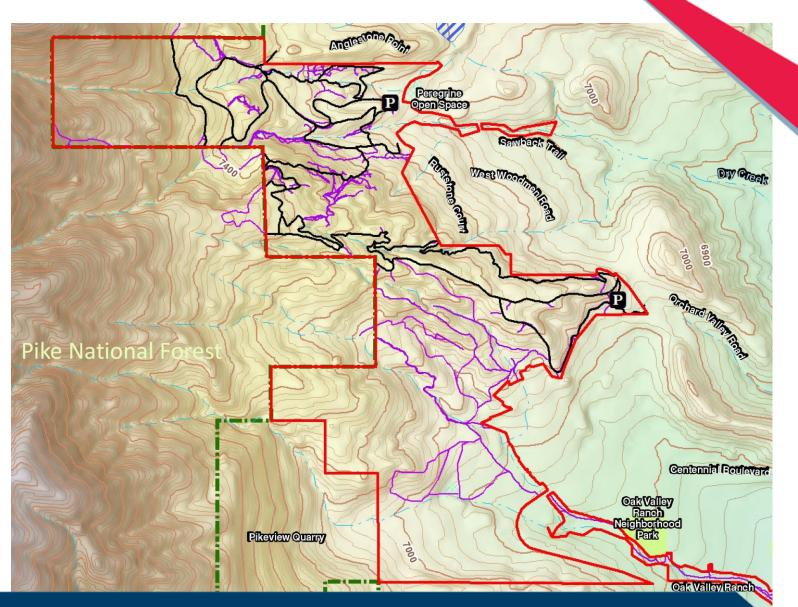
U.S. Air Force Academy

20-foot Contour

#### **Elevation Value**

9500 feet

6500 feet



OLYMPIC CITY USA

## Slope

#### Legend

P Parking/Trailhead

Blodgett Open Space

Designated Trail

Undesignated Trail

Pike National Forest
U.S. Air Force Academy

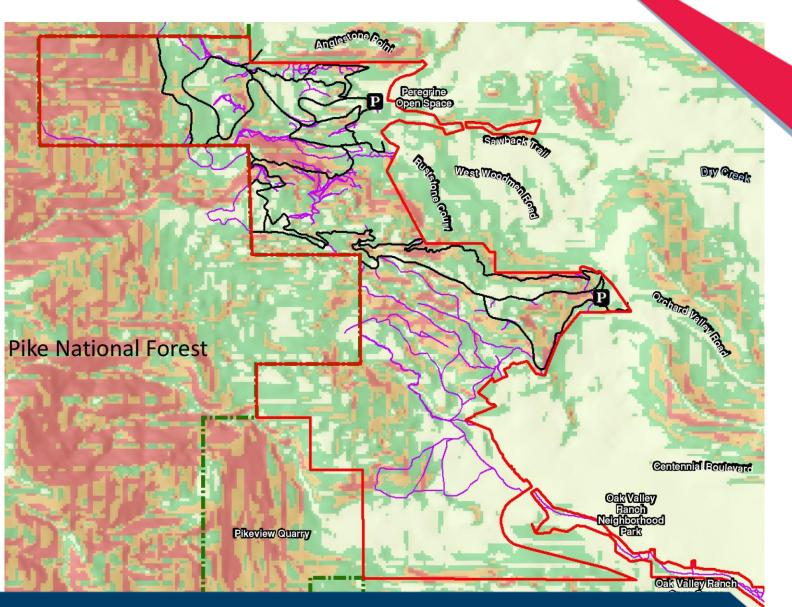
#### **Percent Rise**

0 - 30%

31 - 50%

51 - 60%

61 - 85%



COLORADO SPRINGS

OLYMPIC CITY USA

## **Aspect**

#### Legend

P Parking/Trailhead

Blodgett Open Space

Designated Trail

Undesignated Trail

Flat (-1)

North (0-22.5)

Northeast (22.5-67.5)

East (67.5-112.5)

Southeast (112.5-157.5)

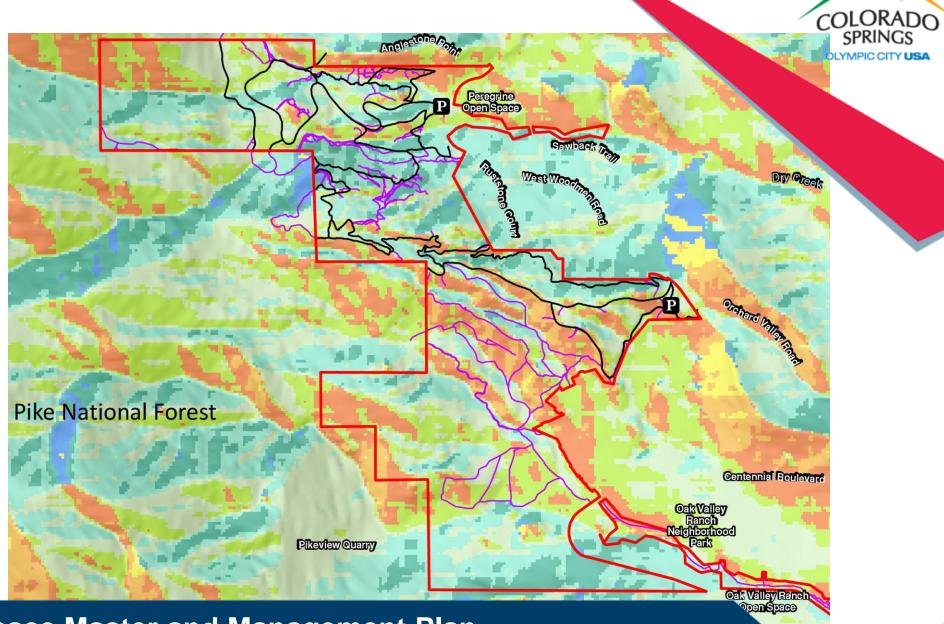
South (157.5-202.5)

Southwest (202.5-247.5)

West (247.5-292.5)

Northwest (292.5-337.5)

North (337.5-360)



## Vegetation

#### Legend

P Parking/Trailhead

Blodgett Open Space

Designated Trail

#### **Vegetation Communities**

Disturbed/Developed

Mixed Conifer

Mixed Conifer Scrub/Shrub

Mixed grassland

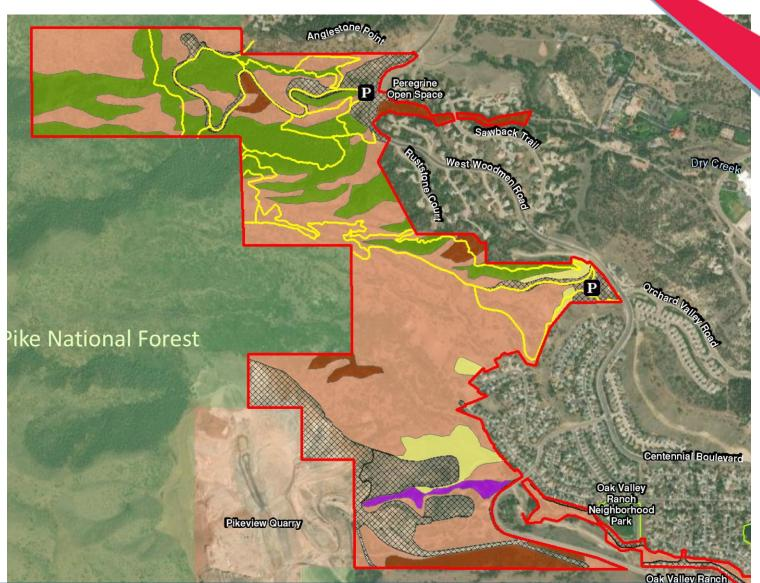
Riparian

Scrub/Shrub

Neighborhood Park

Pike National Forest

U.S. Air Force Academy



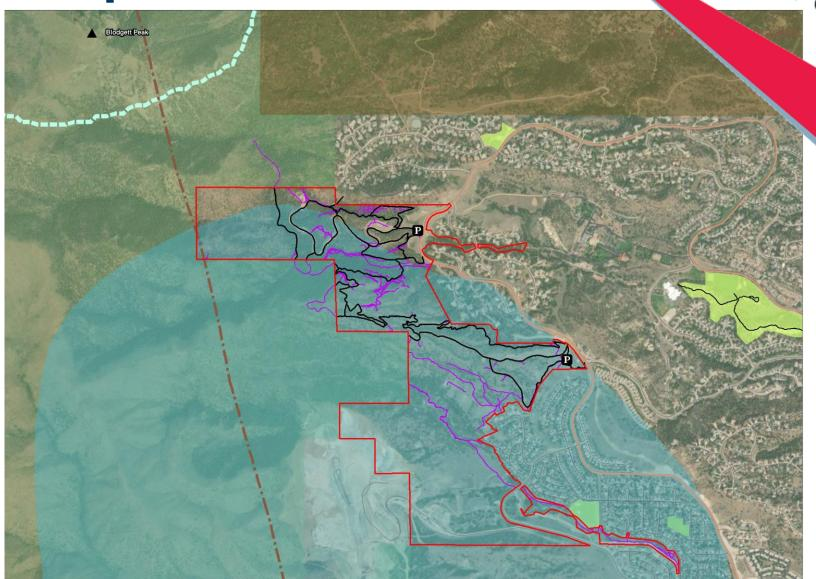


COLORADO SPRINGS

OLYMPIC CITY USA

**Bighorn Sheep Habitat** 

# Parking/Trailhead Blodgett Open Space Designated Trail Undesignated Trail Bighorn Migration Patterns Bighorn Production Area Bighorn Winter Range Neighborhood Park Pike National Forest U.S. Air Force Academy



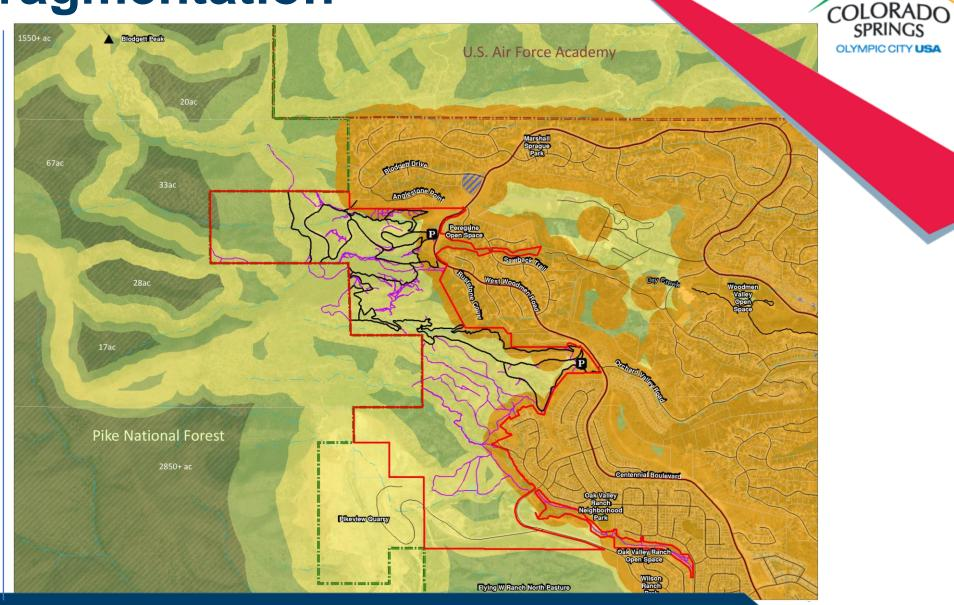
OLYMPIC CITY USA

**Habitat Fragmentation** 

# P Parking/Trailhead Blodgett Open Space Designated Trail Undesignated Trail Parcel Boundary Intermittent Stream Intermittent Poond Pond Pike National Forest U.S. Air Force Academy

High Disturbance Medium Disturbance Secondary Habitat

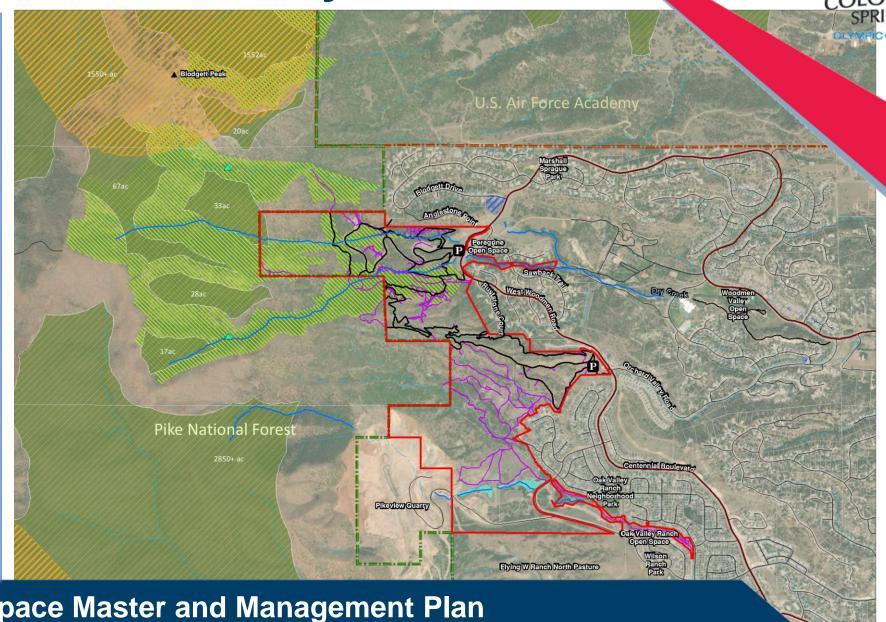
Core Habitat



Site Assessment – Key Habitat Areas

#### Legend Parking/Trailhead Blodgett Open Space **Designated Trail Undesignated Trail** Parcel Boundary Water Crossing Perennial Stream Intermittent Stream Intermittent Poond Pond Pike National Forest U.S. Air Force Academy Riparian Bighorn Production Area Core Habitat

Conifer Forest



# Initial Public Engagement Findings







#### What We Have Hosted So Far...

State of the
Outdoors
(Industry Event)
May 15<sup>th</sup>



Onsite
Community
Activity at South
Trailhead
May 20<sup>th</sup>

Get Outdoors
Event at
Memorial Park
June 3<sup>rd</sup>



Ute Valley Park & North Blodgett
Trailhead
Mornings
June 9 & 10<sup>th</sup>

#### Public Engagement - to date



☐ 761 Directly Engaged Citizens.

Total number of community members reached included 150 people in-person and 611 individual responses from the online input opportunities.

In person counts are based on the number of total dots on the board divided by the number of votes each person got (three yesses and two noes for a total of five votes per person).

- ☐ Five In-Person Public Events.
- ☐ Three Online Project Surveys (General, Visual Preferences, Geo-based).
- ☐ Visual Preferences Boards both Online and In-Person Input.

#### **Visual Preference Board Results**







#### **Visual Preference Board Results**



Image No.	Image Title	Yes Totals (All In Person Events)	No Totals All (In Person Events)	Yes Totals (Online Survey)	No Totals (Online Survey)	All Yes Totals	All No Totals
1	Accessible Trails for Other Power-Driven Mobility Devices	37	34	42	101	79	135
2	Bird and Wildlife Watching	15	2	51	14	66	16
3	Advanced Single-Use Mountain Biking Trails	57	4	132	23	189	27
4	Off-Leash Dog Area and On- Leash Trails	36	9	61	68	97	77
5	Volunteering	20	1	48	6	68	7
6	Multiuse Trails	54	1	133	4	187	5
7	Advanced Single-Use Hiking Trails	66	0	95	17	161	17
8	Chairlift on Adjacent Property to Upper Elevations	25	46	84	55	109	101
9	Picnic Areas and Shelters	17	10	34	31	51	41
10	Nature-based Playground	33	2	28	30	61	32
11	Restrooms	37	13	16	11	53	24
12	Habitat Protection	64	3	82	13	146	16
13	Winter Sports Trails	43	1	80	9	123	10
14	Paragliding and Hang-gliding Launch and Landing Sites	32	36	130	30	162	66
15	Visitor / Regional Trailhead / Interpretive Center	17	9	20	32	37	41
16	Adaptive Management	22	4	19	14	41	18
	Totals	575	175	1,055	458	1,630	633

**Highest YES dot images** 

- □ Advanced Single-Use Mountain Biking Trails
- **☐** Advanced Single-Use Hiking Trails
- **☐** Multi-Use Trails
- □ Paragliding Launch and Landing Sites
- **□** Habitat Protection

**Highest NO dot images** 

□ Accessible Trails for OPDMD

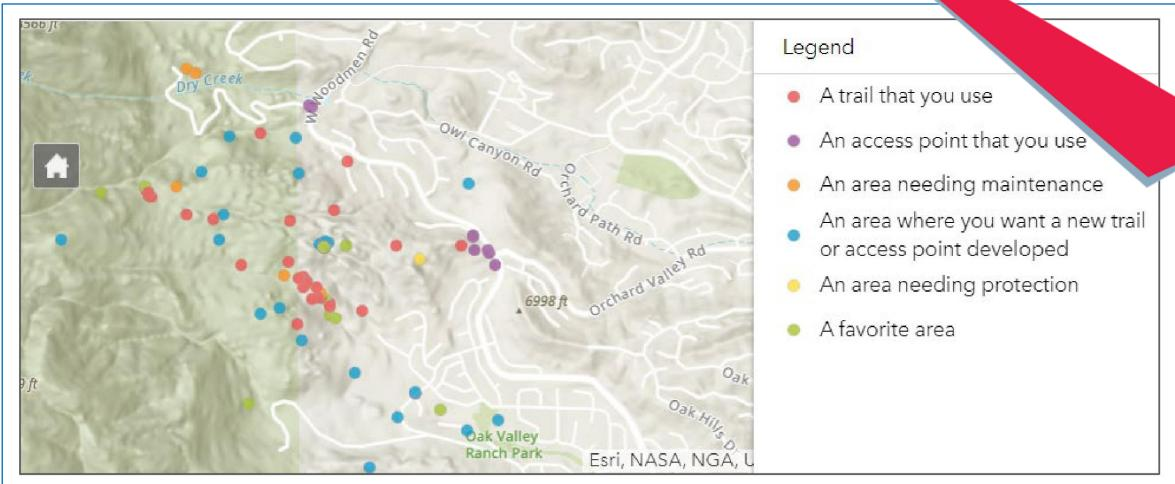
No Clear Preference equal YES / NO dots

- ☐ Chairlift Access to Upper Elevations
- ☐ Off-Leash Dog Area
- ☐ Visitor / Regional Trailhead / Interpretive Center

  Participants (407) were in favor of all other images.

## **ArcGIS Survey123 Results**





Nearly 90% of the 107 participants skipped more than 3 questions.

## **General Survey Results**

# Preferred Experiences

- Views
- Trail Variety/
  Challenging
  Terrain for all
  users
- Peaceful/Less Crowded
- Proximity to Home
- Access to USFS
- Wildlife Encounters
- Undeveloped/ Natural Landscape
- Hiking/Biking/ Trail Running

# **Anticipated Opportunities**

- Preserving
   Natural Character,
   Pine Forest,
   drainages and
   wildlife habitat
- Paragliding Sites
- Additional Trails
- Connectivity:

   Sustainable Trails to
   Blodgett Peak, its
   ridgeline, Ormes Peak
   and to the surrounding
   neighborhoods

# Respondents' Concerns

- User Conflict/ Overcrowding
- Trail and General Maintenance
- Loss of Challenging Trails
- Erosion
- Lack of Enforcement (dogs, night activity, vandalism, litter, e-bikes, rogue trails, dirt bikes & ATVs)
- Dogs
- Uncertainty about Plan recommendations



#### **General Survey Demographics**

Respondents' visits range from daily to never with most visited twice a week to 3 times per month

More than ½ of the respondent's hike to top of Blodgett Peak. Accents range from 2/week to 3-8 /year

Respondent age evenly spread 19-65 years with 10% over 66 or under 18

Respondents predominately live in 80919 with representation from all regional zip codes

Nearly all participants (229) completed all the questions.

## **ArcGIS Survey123 Results**

# Preferred Experiences

- Views
- Trail Variety/ Challenging Terrain
- Peaceful/Less Crowded
- BOS experience meets my needs
- Proximity to Home
- Access to USFS
- Wildlife Encounters
- Undeveloped/ Natural Landscape
- Hiking/Biking/ Trail Running

#### **Anticipated Opportunities**

- Preserving Natural Character and Pine Forest
- Signage
- New Trailhead and Parking
- Additional Biking Trails
- Paragliding Sites
- Additional Trails
- Connectivity: Sustainable Trail to Blodgett Peak, its ridgeline, Ormes Peak and surrounding neighborhoods



Nearly all participants (229) completed all the questions.

# Respondents' Concerns



- User Conflict/ Overcrowding
- Trail and General Maintenance
- BOS users traversing private property & neighborhood impacts
- Lack of Parking
- Loss of Challenging Trails
- Erosion
- Lack of Enforcement
- Dogs
- Uncertainty about Plan recommendations

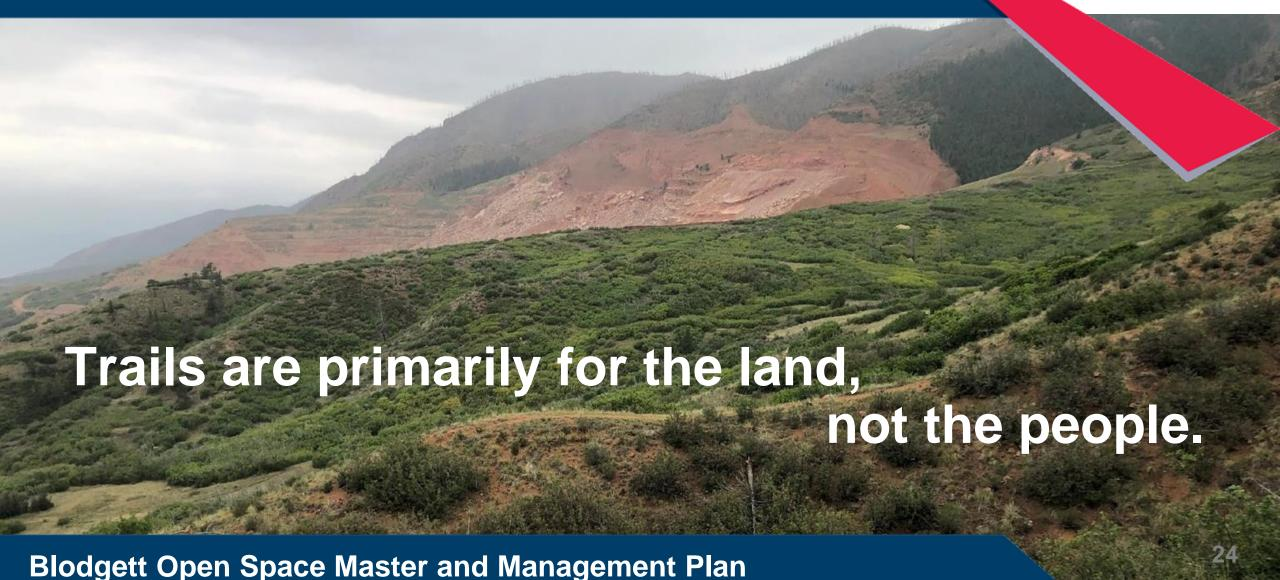
#### 22 August 2023 Community Work Session





# Alternative Approaches





#### **BOS Stats for Consideration**


COLORADO SPRINGS OLYMPIC CITY USA

Existing Trails to stay	About 4.5 miles some sustainable trail, som			
Closing social and system routes	About 12 miles			
New Sustainable Trails	Ranging from about 16-17 miles			

Trailheads Three with parking & comfort amenities







#### **Public Preferences**



#### Management

- 1.Enforcement (dogs, night activity, vandalism, litter, e-bikes, rogue trails, dirt bikes & ATVs)
- 2. Policy (e-bikes, adaptive management (muddy trail closures))
- 3. Maintain facilities, resources and trails
- 4. Concern with overcrowding

#### **Recreation/Access**

- 1. Single-use/directional trails for bikers and hikers
- 2. More technical mountain biking and hiking trails
- 3. Paragliding launch and landing sites
- 4.Add TH's & more Parking
- 5. Protect existing drainages, wildlife and wildlife habitat
- 6. Chairlift, off-leash area, Regional TH Center

#### **USFS/CPW**

- 1.Sustainable and direct hiking trail to top of Blodgett with connections to Ormes Peak and the ridgeline
- 2. Sustainable multiuse trail to top of Blodgett with connections to Ormes Peak and the ridgeline

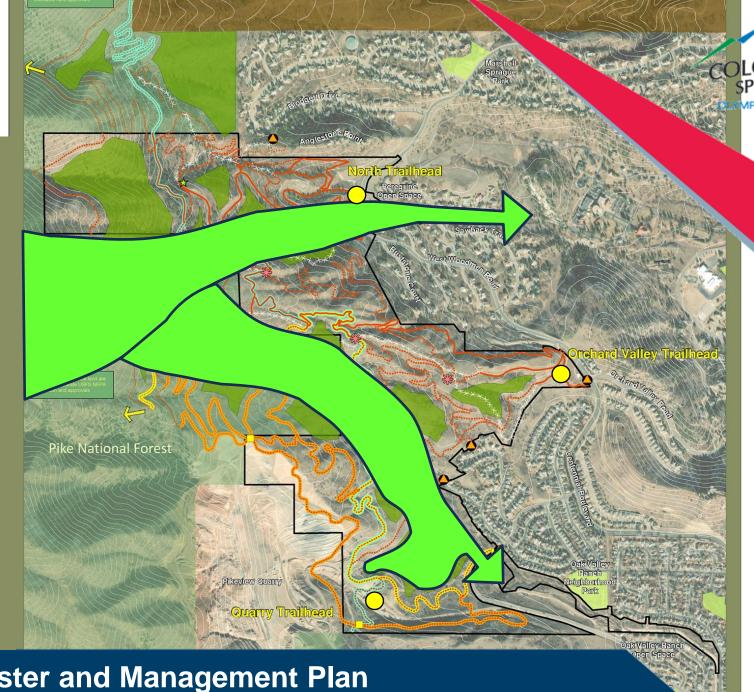
This is what we heard...

**Alternative Concepts I & II** Alternative Concept I Alternative Concept II SMALL GROUP RESPONSE FORM Blodgett Open Space Master and Management Plan ALTERNATIVE CONCEPTS I AND II Our group's level of support (circle only one number below): We particularly like these things about the Alternative Concept I: (Note: Please remember to also include the reason for why you like this feature. Also use your marker to place a number on the map which corresponds with any site-We have the following concerns about the Alternative Concept I: (Note: Please remember to also include the reason for each concern. Also use (Note: Mease remember to also include the reason for each concern. Also use your marker to place a number on the map which corresponds with any site-Stay Informed! 置 719-799-6662 区 BlodgettMasterPlan@gmail.com coloradosprings.gov/BlodgettMasterPlan

# Alternative Concept I

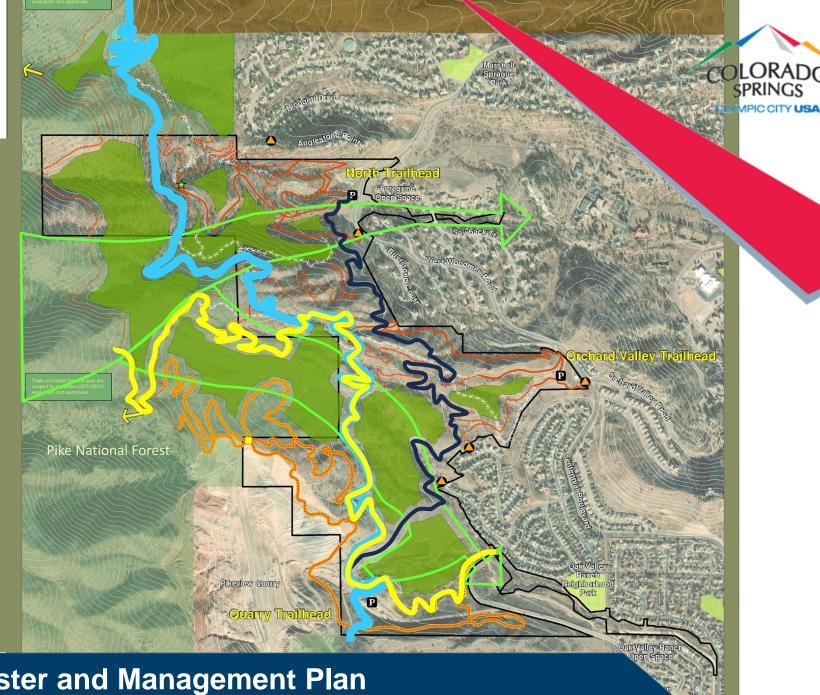


- P Parking/Trailhead
- Activity Hub
- Grade Separated Trail Crossing
- Neighborhood Access
- Trail Hub
- Potential Future USFS
  Blodgett Peak Access
- Existing Designated Trail
- Proposed Trail
- Chamberlain Trail
- One-Way Bicycle Trail
- Park to Peak Trail
- Park to Peak and Chamberlain Trail
- ×××× Designated Trail To Be Closed
- Protected Habitat Area
- Neighborhood Park
- Pike National Forest
  - U.S. Air Force Academy



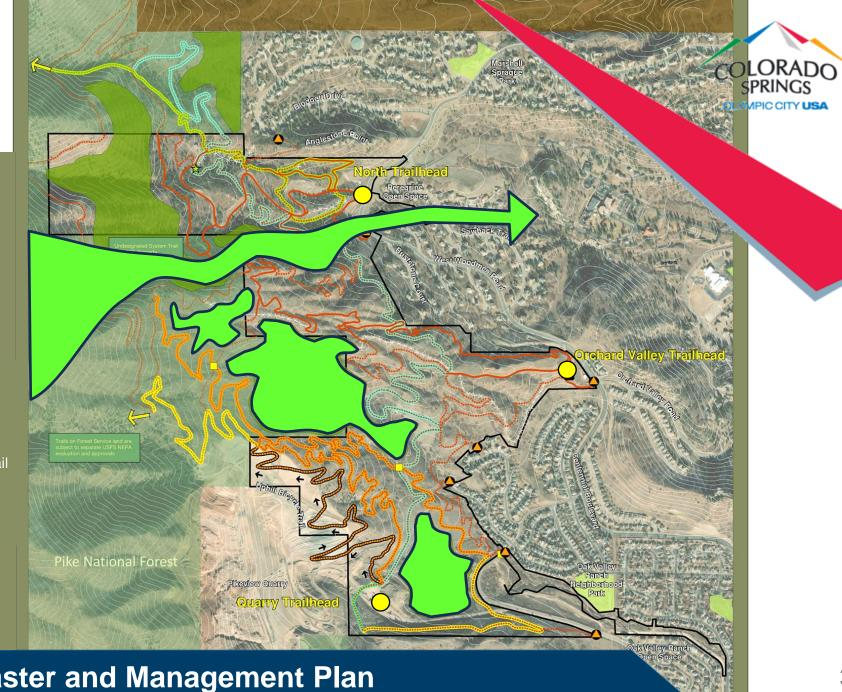
# **Alternative** Concept I

- Blodgett Open Space
  - Parking/Trailhead
  - Activity Hub
  - Grade Separated Trail Crossing
  - Neighborhood Access
  - Trail Hub
- Potential Future USFS Blodgett Peak Access
- Existing Designated Trail
- Proposed Trail
- Chamberlain Trail
- One-Way Bicycle Trail
- Park to Peak Trail
- Park to Peak and Chamberlain Trail
- ×××× Designated Trail To Be Closed
- Protected Habitat Area
- Neighborhood Park
- Pike National Forest
- U.S. Air Force Academy



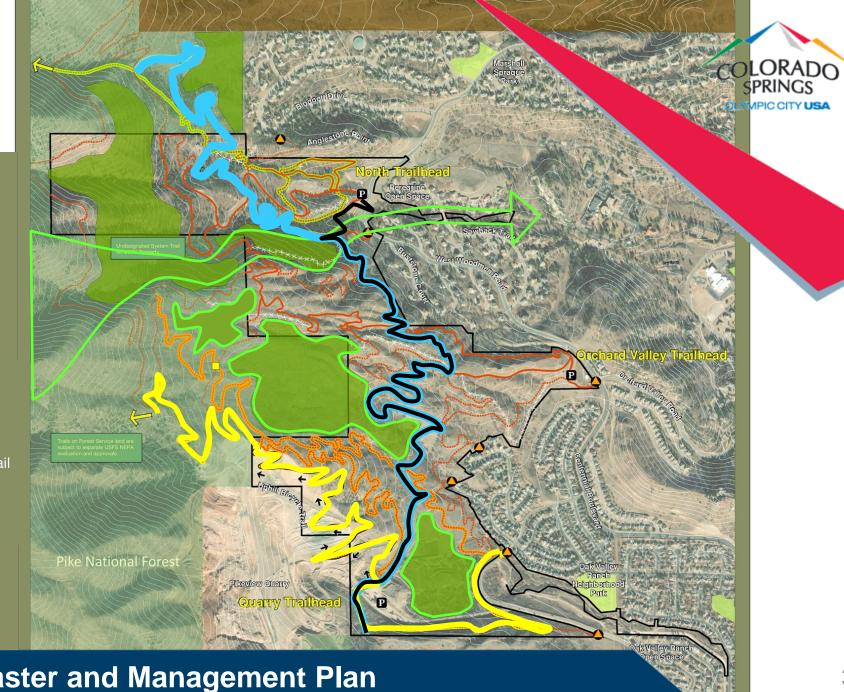
# Alternative Concept II

- Blodgett Open Space
- P Parking/Trailhead
- Activity Hub
- Grade Separated Trail Crossir
- Neighborhood Access
- Potential Future USFS Blodgett Peak Access
- Existing Designated Trail
- Proposed Trail
- Chamberlain Trail
- One-Way Bicycle Downhill Trail
- Park to Peak Trail
- Park to Peak and One-Way Uphill Bicycle Trail
- Park to Peak and Chamberlain Trail
- Hiking Only Trail
- ×××× Designated Trail To Be Closed
- Protected Habitat Area
- Neighborhood Park
- Pike National Forest
- U.S. Air Force Academy

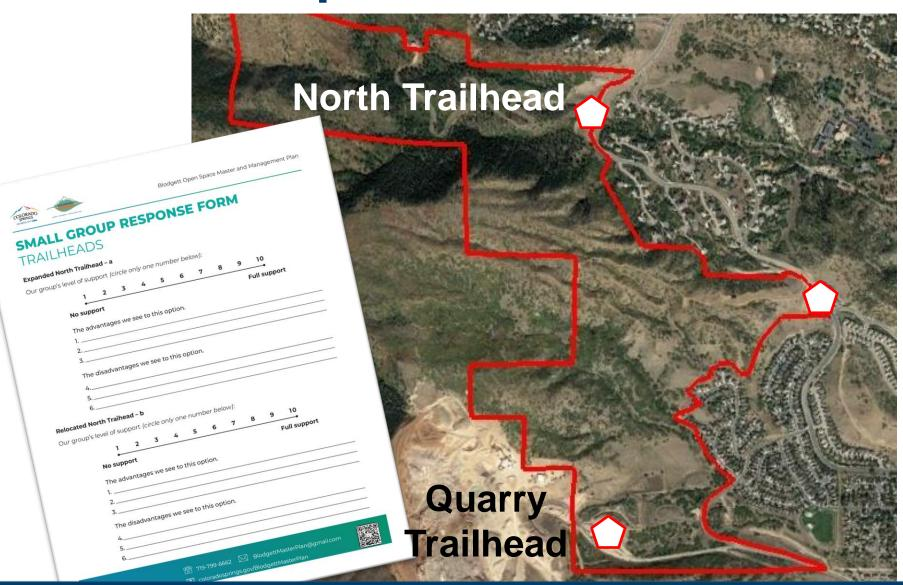


# Alternative Concept II

- Blodgett Open Space
- P Parking/Trailhead
- Activity Hub
- Grade Separated Trail Crossir
- Neighborhood Access
- Potential Future USFS
  Blodgett Peak Access
- Existing Designated Trail
- Proposed Trail
- Chamberlain Trail
- One-Way Bicycle Downhill Trail
- Park to Peak Trail
- Park to Peak and One-Way Uphill Bicycle Trail
- Park to Peak and Chamberlain Trail
- Hiking Only Trail
- ×××× Designated Trail To Be Closed
- Protected Habitat Area
- Neighborhood Park
- Pike National Forest
- U.S. Air Force Academy



#### **Trailhead Options**





Orchard Valley Trailhead

#### **USDA USFS Pike Peak Ranger District**

**Blodgett Peak Access** 

Blodgett Open Space Master and Managem

SMALL GROUP RESPONSE FORM USFS CONNECTION PREFERENCES

degradation of the natural resources (such as erosi seeps, wildlife disruption, tree root undermining).

Hiking only

Would your group support the concept of two sustainal Would your group support the concept of Blodgett Peak?

Divugett Peak?

Dives, with stone stairs so the route remains steep and direct

☐ Yes during lambing season only

Tyes, with some reroutes to minimize the steepness

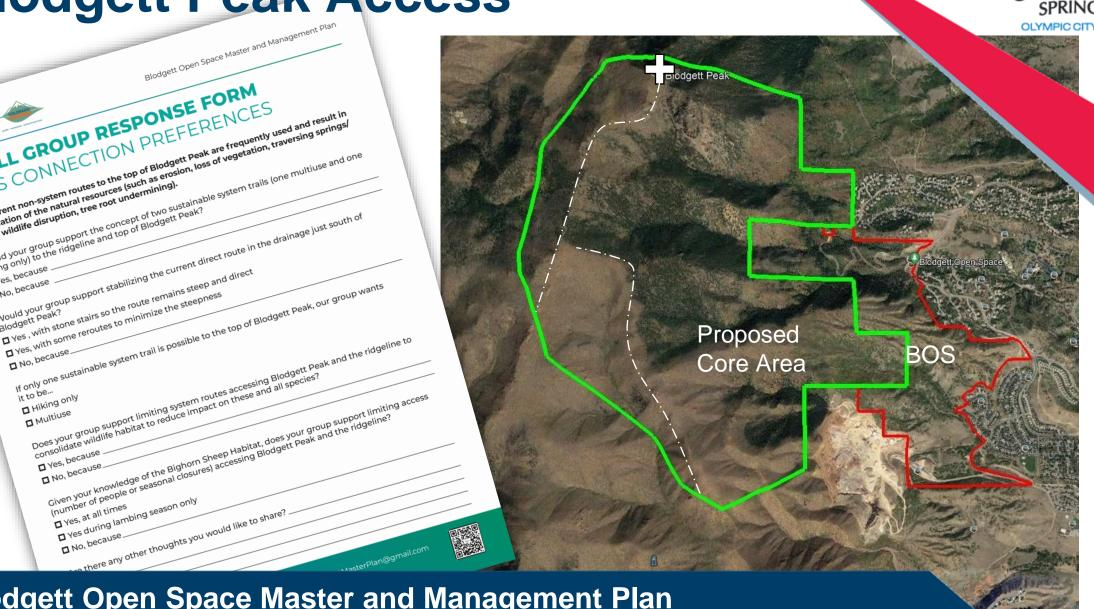
The current non-system routes to the top of Blodgett peak are frequently used and result in degradation of the natural resources (such as erosion, loss of vegetation, traversing springs) The current non-system routes to the top of Blodgett peak are frequently used and result in degradation of the natural resources (such as erosion, loss of vegetation, traversing springs).

The current non-system routes to the top of Blodgett peak are frequently used and result in the current non-system routes to the top of Blodgett peak are frequently used and result in the current non-system routes to the top of Blodgett peak are frequently used and result in the current non-system routes to the top of Blodgett peak are frequently used and result in the current non-system routes to the top of Blodgett peak are frequently used and result in the current non-system routes to the top of Blodgett peak are frequently used and result in the current non-system routes to the top of Blodgett peak are frequently used and result in the current non-system routes to the top of Blodgett peak are frequently used and result in the current non-system routes to the top of Blodgett peak are frequently used and result in the current non-system routes to the top of Blodgett peak are frequently used and result in the current non-system routes to the top of Blodgett peak are frequently used and result in the current non-system routes to the current non-syst

Would your group support the concept of two sustainable system trails (one multiuse and one hiking only) to the ridgeline and top of Blodgett Peak?

Would your group support stabilizing the current direct route in the drainage just south of Blodgett Peak?

Does your group support limiting system routes accessing Blodgett Perconsolidate wildlife habitat to reduce impact on these and all species?





#### 22 August 2023 Community Work Session

## **Summary of Community Input**





**Blodgett Open Space Master and Management Plan** 

# 22 August 2023 Community Work Session Summary of Community Input

### **Highly Preferred Elements and Experiences**

- Integrated and contiguous habitat protection areas
- Buffering neighborhoods from open space uses – trails and trailheads
- Wayfinding Signage
- Use Areas
  - Trail Hubs
  - Paragliding Sites
  - Dog run area

- Trails
  - Use Designated Trails
    - Uphill bike only
    - Downhill bike only
    - Hiking only
  - Trail Variety/ Challenging Terrain
  - Trail Connectivity
    - North/South trail options
    - Chamberlain Trail higher in BOS
    - Surrounding neighborhoods
    - BOS Trail system optimization thru USFS lands
    - Sustainable Multi-Use Trail to Blodgett Peak, its ridgeline, Ormes Peak - Access to USFS lands
  - Trailheads
    - Expand North and Orchard Valley
    - Add Quarry Trailhead



### Concerns

- User ConflictOvercrowding
- Trail and General Maintenance
- Lack of Enforcement
  - Dogs off leash
  - Nighttime nefarious activities
  - Existing traffic and high speeds on Centennial and Allegheny
- Uncertainty about future USFS access and trail continuity

Key Highlights from August 22<sup>nd</sup> Event and Online Input as of 9.26.23



#### **Event Feedback Results**

- 112 People in Attendance with an estimated 14 Small Group Teams of 4-5 people provided feedback on the concepts presented. Some attendees left without participating in the small group sessions or left without handing in their forms. This is an estimate based on the input collected at the end of the evening.
- ☐ 14 Small Group Teams of 4-5 people provided feedback on the two concepts presented.
  - ✓ Out of 10 points, Concept 1's average level of support was 6.
  - ✓ Out of 10 points, Concept 2's average level of support was 7.

#### Online Survey Feedback Results as of 9.26.23 (Survey closes on October 8<sup>th</sup>)

- ☐ 35 Responses to date.
- ✓ Out of 35 respondents, only 3 fully support Concept 1.
- ✓ Out of 35 respondents, only 1 fully does not support Concept 2.
- ✓ Concept 1 currently has low levels of support; out of 10 points, the average is 3.
- ✓ Concept 2 currently has high levels of support; out of 10 points, the average is 9.

<sup>\*</sup>More from the online results will be shared when the survey closes.

#### **Trailhead Option Results**

#### **Trailhead Options Results from Event (out of 10 points total for support)**

- ✓ Average level of support for Expanded North Trailhead A was 6
- ✓ Average level of support for Expanded North Trailhead B was 4
- ✓ Average level of support for Orchard Valley Trailhead was 8
- Average level of support for New Quarry Trailhead was 9

#### **Trailhead Options Results from Online Survey (out of 10 points total for support)**

- Average level of support for Expanded North Trailhead A was 7
- ✓ Average level of support for Expanded North Trailhead B was 5
- ✓ Average level of support for Orchard Valley Trailhead was 8
- ✓ Average level of support for New Quarry Trailhead was 9

North Trailhead A

North Trailhead B

**Orchard Valley** 











**Key Highlights from August 22<sup>nd</sup> Event and Online Input as of 9.26.23** 

Online Survey Feedback Results as of 9.26.23 (Survey closes on October 8th) cont'd

#### **USFS** Preferences for sustainable systems to the top of Blodgett Peak:

- ✓ 4 preferred hiking only
- √ 31 Preferred multiuse
- ✓ 30 support the concept of two sustainable system trails to the ridgeline and the peak while 6 do not support that.


#### **USFS** Preferences for stabilizing the current direct route in the drainage just south of Blodgett Peak:

- ✓ 19 said yes with stone stairs
- √ 10 said yes with some reroutes
- ✓ 7 said no

USFS Preferences for support for limiting system routes accessing Blodgett Peak and the ridgeline to consolidate wildlife habitat to reduce impact on these and all species:

- ✓ 17 said yes
- ✓ 18 said no





**Key Highlights from August 22<sup>nd</sup> Event and Online Input as of 9.26.23** 



Online Survey Feedback Results as of 9.26.23 (Survey closes on October 8th) cont'd

USFS Preferences for support for limiting system routes accessing Blodgett Peak and the ridgeline to consolidate wildlife habitat to reduce impact on these and all species:

- ✓ 17 said yes
- ✓ 18 said no

USFS Preferences for supporting limited access to Blodgett Peak and the Ridgeline for Bighorn Sheep:

- ✓ 21 said yes at all times
- ✓ 22 said yes during lambing season only
- ✓ 12 said no



## Next Steps





## **Next Steps**

TO LODADA	
COLORADO	
OLYMPIC CITY USA	

4 October	7:30 am	TOPS Working Committee Update
10 October	1:30 pm	SAC and Staff #5
12 October	7:30 am	Parks Advisory Board (PAB) Update
17 October	5:30 pm	Community Activity at Flying W Ranch – presentation of Recommended MMP and small group input activities
Mid-Dec thru Mid-Jan online		Community Activity – review and comment on Draft Blodgett Open Space Master and Management Plan
7 Feb 2024	7:30 am	TOPS Working Committee presentation of Recommended BOS MMP
8 Feb 2024	7:30 am	PAB Presentation of Recommended BOS MMP
6 March 2024	7:30 am	TOPS Working Committee recommendation to PAB on BOS MMP
14 March 2024	7:30 am	PAB Action for approval on BOS MMP

#### COLORADO SPRINGS PARKS AND RECREATION DEPARTMENT

#### **TOPS WORKING COMMITTEE**

Date: October 4, 2023

**Item Number:** Presentation Item # 1

Item Name: Presentation of the Blodgett Open Space Master and Management Plan

public process

#### **SUMMARY**:

Through an extensive public process, Staff and the consultant team (Tapis Associates) are engaged in the Blodgett Peak Open Space Master and Management Plan. The public process is approximately halfway completed with refinement of the plan alternative to be presented to the community in October.

#### PREVIOUS COUNCIL ACTION:

N/A

#### **BACKGROUND:**

Blodgett Open Space, located on the northwest side of Colorado Springs, consists of multiple parcels of Trails, Open Space and Parks (TOPS) program acquired land over the past 20 years. The original Blodgett Open Space was first acquired in 2001. In recent years, the City of Colorado Springs Parks, Recreation and Cultural Services Department (PR&CS) purchased additional land in 3 phases for the expansion of the open space. The most recent purchase on 153 acres occurred in the spring of 2021. The entirety of Blodgett Open Space comprises of 384 acres.

To establish a holistic new plan for the long-range development and management of Blodgett Open Space, the PR&CS selected Tapis Associates to lead and facilitate an Open Space Master Plan and a Maintenance Management Plan (Management Plan). The combination of these plans will guide efforts to develop improvements and appropriately manage the open space over the next 10 to 15 years to meet todays and tomorrows demands for the Colorado Springs Community and Pikes Peak Region.

The Blodgett Open Space has been used for passive recreation, including hiking, mountain biking and wildlife viewing. The open space also serves as a gateway to the Pike National Forest and several undesignated trails, including access to Blodgett Peak. With the increase in visitation, newly acquired properties, extensive development of rogue trails and an outdated master plan for the open space, the necessity for the comprehensive planning and resource oversight is critical.

The master and management plan for Blodgett Open Space seeks to create a balance between the need to protect and maintain the open space's historic and natural resource integrity with the need to serve the ever expanding base of current and future users. At the start of this planning process, the City determined that natural/cultural resource management and public access could be most effectively balanced by managing the open space properties together. The properties are being collectively named and managed as Blodgett Open Space.

The master plan process began in April 2023 with the City working with a variety of technical experts to conduct baseline surveys of the property. Data was collected to inform the plan through a variety of methods including numerous site visits, an active stakeholder action committee, online surveys, in person meetings, and review of existing resource studies.

To help guide the planning process project givens were presented and adopted by participants of the community meetings. The givens identify those elements of the master and management plan that are not negotiable. They represent the responsibilities of the Parks, Recreation and Cultural Services Department and provide the parameters for the decisions that were made through the Blodgett Open Space master planning process.

From within this framework, master plan participants and the project team identified the key issues to be addressed throughout the process and established the project goals and guiding principles that served as the guidepost in the decision making process for the master and management plan. Guiding principles will be developed on the management and stewardship of the open space through preservation of the natural and cultural resources, balancing wildlife with management practices, implementing a sustainable trail system, improving forest health, and developing partnerships.

As of October 1, the process has included six in person engagement opportunities and three project surveys. The engagement was used to introduce the project, understand and discuss the issues, challenges, opportunities, and possibilities within Blodgett Open Space as well as possible access to Blodgett Peak on forest service lands. The public had an opportunity to hear the cohesive summary of the feedback and initial trail system and trailhead concepts at the community work session on August 22, 2023. Attendees were asked to work in small groups, discuss the concepts and provide feedback. This information collected is shaping the final draft recommendations that will be presented at the October 17<sup>th</sup> public meeting.

The Blodgett Open Space Master and Management Plan will represent a significant collaboration between the planning team, staff, United States Forest Service, Unites States Air Force Academy, neighborhood HOA's, numerous partnership organizations and the general public. This master plan will guide the future of this important park resource for the next 10-15 years.

A comprehensive overview and presentation of the final draft Blodgett Open Space Master and Management Plan will be presented to the TOPS Working Committee in February 2024 and final consideration for March of 2024.

#### **FINANCIAL IMPLICATIONS:**

N/A

#### **BOARD/COMMISSION RECOMMENDATION:**

N/A

#### **ALTERNATIVE:**

NI/Λ

#### **RECOMMENDATION:**

Presentation item only, no action necessary at this time.

#### PROPOSED MOTION:

Presentation item only, no action required at this time.

#### **Attachments:**

Blodgett Open Space Master and Management Plan presentation.

All public meeting material to date for the Blodgett Open Space Master and Management Plan, along with compiled comments received throughout the public process, can be reviewed at: www.coloradosprings.gov/BlodgettMasterPlan

#### **PARTIES NOTIFIED OF THIS MEETING:**

Participants of the Blodgett Open Space Master and Management Plan Process Blodgett Open Space Stakeholder Action Committee Project Partners Trails and Open Space Coalition



TOPS Working Committee
City of Colorado Springs
Parks, Recreation and Cultural
Services

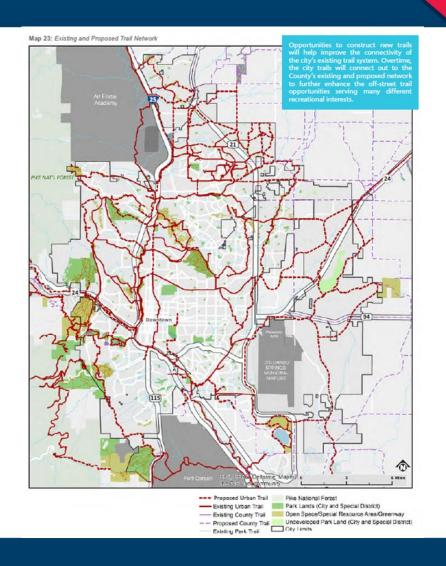
Emily Duncan- Trails Development Coordinator



## PARK SYSTEM MASTER PLAN



 A framework to guide the urban trail system network and connections, including local and regional connectivity

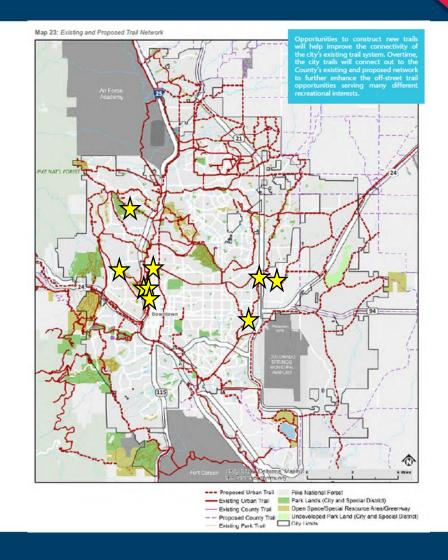


## PARK SYSTEM MASTER PLAN



 A framework to guide the urban trail system network and connections, including local and regional connectivity

Projects Underway
(Construction, Design, Budgeting)



## **LEGACY LOOP: ROCK ISLAND TRAIL**



- Construction of Rock Island Trail from Van Buren Street to Templeton Gap
- Underpasses at Nevada and Cascade Avenue
- Funded by: TOPS Trails, LWCF Grant and Colorado the Beautiful Grant
- Tentative early 2024 completion



## **LEGACY LOOP: ROCK ISLAND TRAIL**

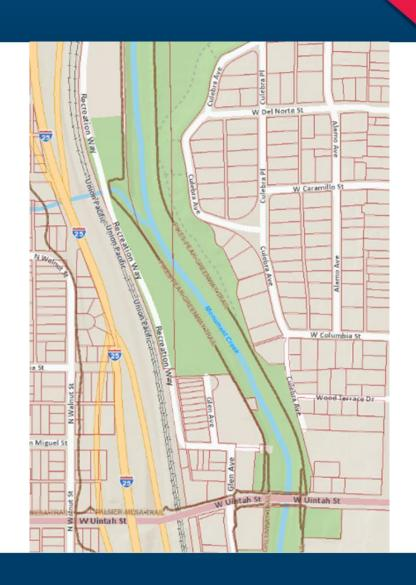


- Construction of Rock Island Trail from Van Buren Street to Templeton Gap
- Underpasses at Nevada and Cascade Avenue
- Funded by: TOPS Trails, LWCF Grant and Colorado the Beautiful Grant
- Tentative early 2024 completion



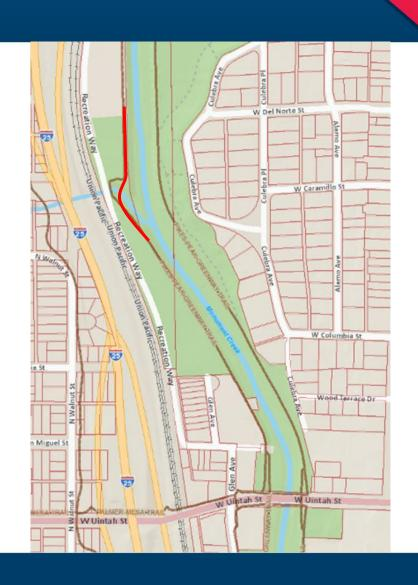


- Construction of Pikes Peak Greenway (West) from Legacy Loop Trailhead south to Uintah
- Span of Mesa Creek
   Confluence with pedestrian
   Bridge
- Funded by: TOPS Trails, LWCF Grant and PLDO funding
- Tentative early 2024 completion





- Construction of Pikes Peak Greenway (West) from Legacy Loop Trailhead south to Uintah
- Span of Mesa Creek
   Confluence with pedestrian
   Bridge
- Funded by: TOPS Trails, LWCF Grant and PLDO funding
- Tentative early 2024 completion





- Construction of Pikes Peak Greenway (West) from Legacy Loop Trailhead south to Uintah
- Span of Mesa Creek
   Confluence with pedestrian
   Bridge
- Funded by: TOPS Trails, LWCF Grant and PLDO funding
- Tentative early 2024 completion



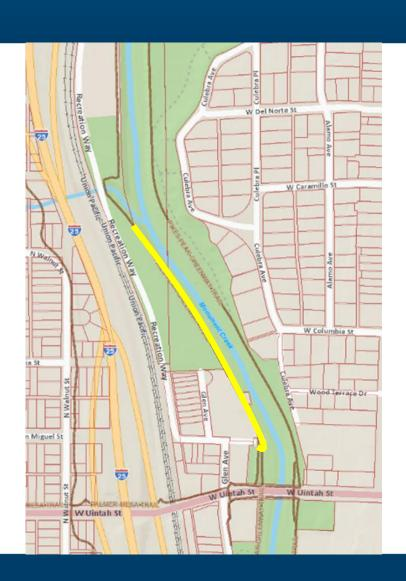


- Construction of Pikes Peak Greenway (West) from Legacy Loop Trailhead south to Uintah
- Span of Mesa Creek
   Confluence with pedestrian
   Bridge
- Funded by: TOPS Trails, LWCF Grant and PLDO funding
- Tentative early 2024 completion





- Undergrounding of overhead utilities from Mesa Creek Confluence to Uintah
- Funded by: SIP Program with Colorado Springs Utilities, TOPS Trails, PLDO funding
- Tentative late Fall 2023 completion
- Trail development to follow



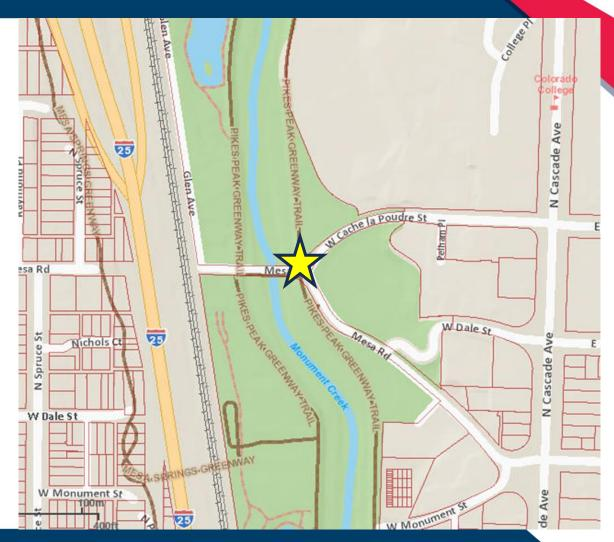


- Undergrounding of overhead utilities from Mesa Creek Confluence to Uintah
- Funded by: SIP Program with Colorado Springs Utilities, TOPS Trails, PLDO funding
- Tentative late Fall 2023 completion
- Trail development to follow





- Partnership with Colorado Springs Utilities for expanded trail access and utility maintenance
- Underpass access at Mesa Road for Pikes Peak Greenway
- Starting Construction 10/9
- Anticipated reopening early Summer 2024





- Partnership with Colorado Springs Utilities for expanded trail access and utility maintenance
- Underpass access at Mesa Road for Pikes Peak Greenway
- Starting Construction 10/9
- Anticipated reopening early Summer 2024



## SAND CREEK TRAIL ROCK ISLAND TRAIL



- Sand Creek Trail: Palmer Park Blvd. to Constitution
- Rock Island Trail: Sand Creek at Powers to Constitution
- Funding: CDOT grant and TOPS Trails
- 2024 Bid and Construction



## SAND CREEK TRAIL ROCK ISLAND TRAIL



- Sand Creek Trail: Palmer Park Blvd. to Constitution
- Rock Island Trail: Sand Creek at Powers to Constitution
- Funding: CDOT grant and TOPS Trails
- 2024 Bid and Construction

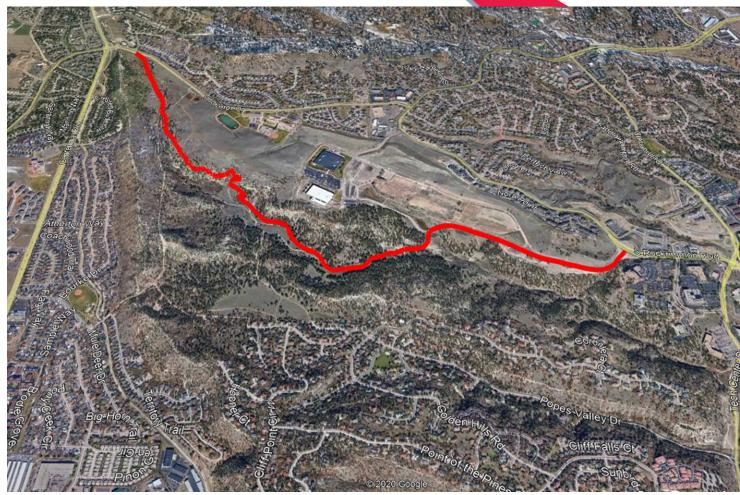


## **UTE VALLEY REGIONAL TRAIL**



- Wide, groomed regional trail: Tier 3
- Staff and Contractor construction
- TOPS Ute Valley Funding

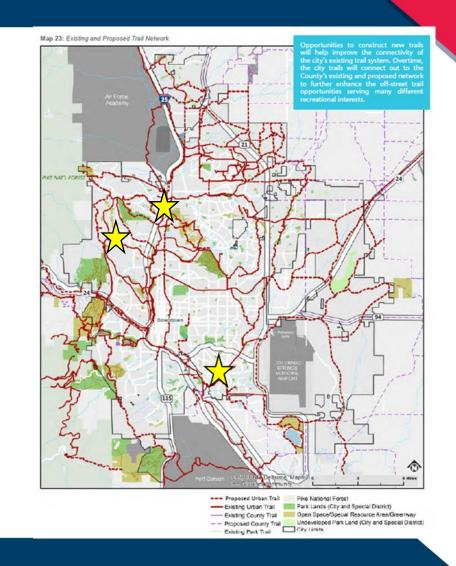




### RECENTLY COMPLETED PROJECTS




- Pikes Peak Greenway
  - Rockrimmon Blvd. to Cottonwood Creek Trail
- Sinton Trail
  - At Garden of the Gods Road
- Sand Creek Trail
  - At Hancock Expressway



## RECENTLY COMPLETED PROJECTS



- Pikes Peak Greenway
  - Rockrimmon Blvd. to Cottonwood Creek Trail
- Sinton Trail
  - At Garden of the Gods Road
- Sand Creek Trail
  - At Hancock Expressway



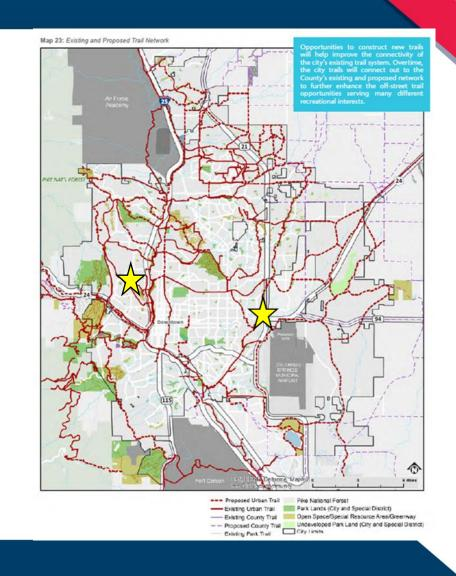
### 2024 URBAN TRAIL PROJECTS



## <u>Urban Trail Design</u>

### Sand Creek Trail

- Airport Road to Palmer Park
- Palmer Mesa Trail
  - Mesa Road



## **QUESTIONS? THANK YOU!**



