

MIDLAND CORRIDOR BIKE BOULEVARDS

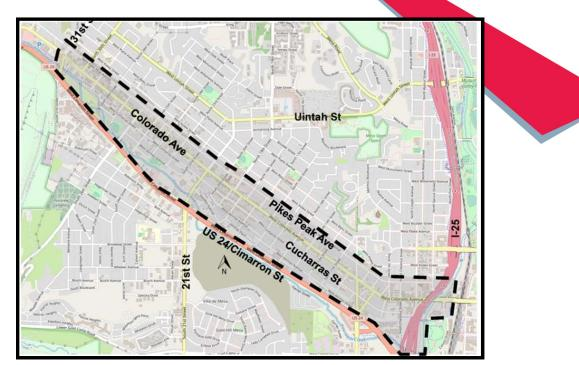
PUBLIC INFORMATION MEETING

04/25/2024 Department of Public Works

MIDLAND CORRIDOR TRANSPORTATION STUDY



- Completed in
 November 2022
- Study Purpose
- Recommendations were advanced to the Greater Westside Community Plan



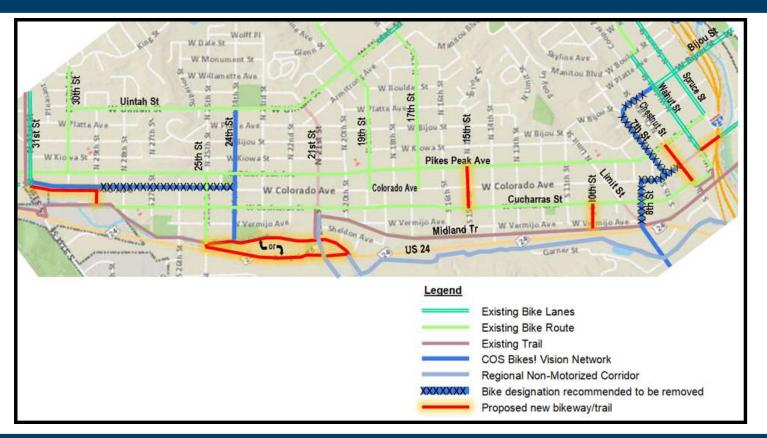
MIDLAND CORRIDOR STUDY RECOMMENDATIONS-BIKES



- Prioritize parking, rather than bike lanes, along Colorado Avenue
- Construct a two-way off-street trail along the south side of Colorado Avenue between 31st Street and 29th Street
- Create a new off-street connection between the Midland Trail and the new Colorado Avenue trail at the 29th Street alignment
- Designate the parallel routes along Cucharras Street and Pikes Peak Avenue (rather than Colorado Avenue) for bicycle travel
- If/as Colorado Avenue is reconstructed, include segments of raised median for pedestrian and cyclist crossing refuge
- Improve the locations where the Midland Trail crosses channelized right-turns along US 24
- Consider a traffic signal or other crossing safety treatment at the intersection of Cucharras Street/21st Street
- Install more wayfinding signs to and from the Midland Trail

MIDLAND CORRIDOR STUDY RECOMMENDATIONS-BIKES (CONT'D)





4

BICYCLE BOULEVARDS: NOT BIKE LANES

- Definition: A Low-Volume, Low-Speed Street Optimized For Bicycle Travel Using Treatments such as:
 - Traffic Calming and Reduction Techniques
 - Traffic Signage and Pavement Markings
 - Intersection Crossing Treatments
- Motor Vehicle Volumes of Less Than 3,000 To 4,000 Vehicles Per Day (vpd)
- Ideally, Motorized Vehicle Traffic Volume Below 1,500 vpd Preferred
- Desired Speed Differential Between Motor Vehicles and Bicyclists: 15 Miles Per Hour





CITIES WITH BICYCLE BOULEVARDS





Albuquerque, NM



Berkeley, CA



Rochester, NY

CITIES WITH BICYCLE BOULEVARDS










Long Beach, CA San Luis Obispo, CA New York, NY

SIGNING EXAMPLES







kinson s

PAVEMENT MARKINGS









COLORADO SPRINGS

DESIGNATION ON MAPS





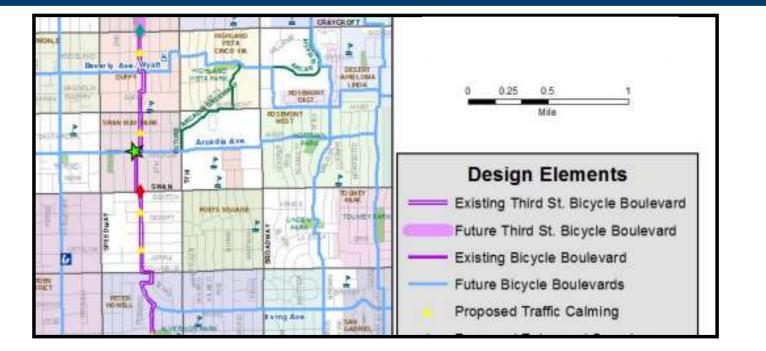
Denver, Colorado

LEGEND



DESIGNATION ON MAPS





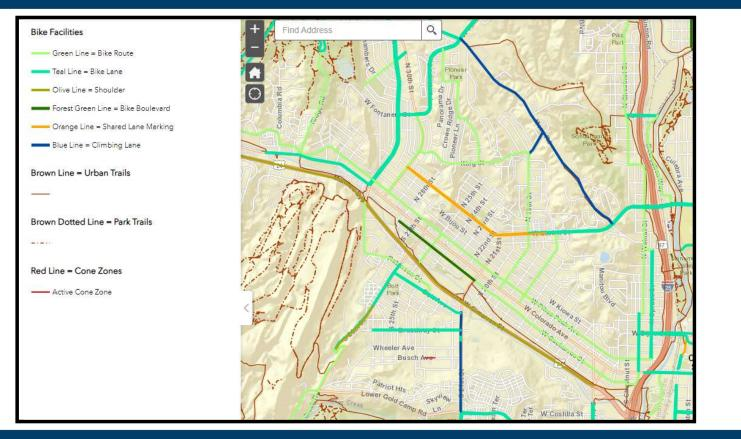
Tucson, Arizona

Public Meeting: Midland Corridor Bike Boulevards

11

DESIGNATION ON MAPS





Colorado Springs





Cucharras Street and 8th Street







Cucharras Street and Limit Street







Cucharras Street and 14th Street

Public Meeting: Midland Corridor Bike Boulevards

15







Cucharras Street and 26th Street





Pikes Peak Avenue and 30th Street

Public Meeting: Midland Corridor Bike Boulevards

17



Bike Permeable Median Barrier San Obispo, California



COLORADO SPRINGS OLYMPIC CITY USA



Bike Permeable Median Barrier Albuquerque, New Mexico

Public Meeting: Midland Corridor Bike Boulevards

19



Full Closure Bike Permeable Median







Diagonal Bike Permeable Median



Partial Closure/Diverter









Mini Roundabouts







WHAT THE PROJECT IS INTENDED TO DO

- Use signing and pavement markings to designating routes as Bicycle Boulevards
- Consider intersection treatments for challenging intersections
- Create a safer and more enjoyable cycling experience
- Calm speeding traffic on Cucharras Street and Pikes Peak Avenue





WHAT THE PROJECT WILL NOT DO



- Add Striped Bike Lanes To Cucharras Street or Pikes Peak Avenue
- Remove On-Street Parking



NEXT STEPS



- Stakeholder Meetings
- Final Public Meeting
- Design and Implementation



THANK YOU FOR ATTENDING



Now it's your turn. We want community feedback

Questions/Comments?

Next public meeting – Summer/Fall 2024 SURVEY LINK: https://arcg.is/0LePDL0

